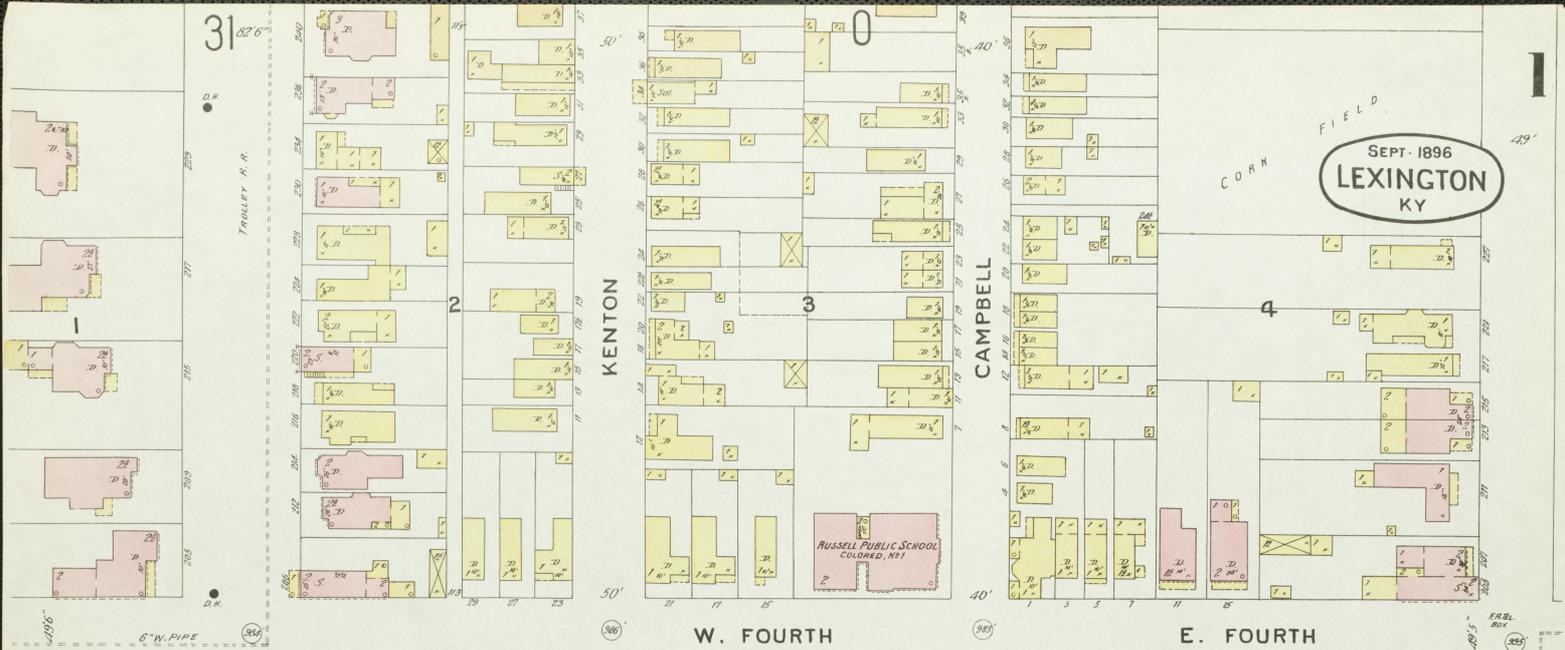
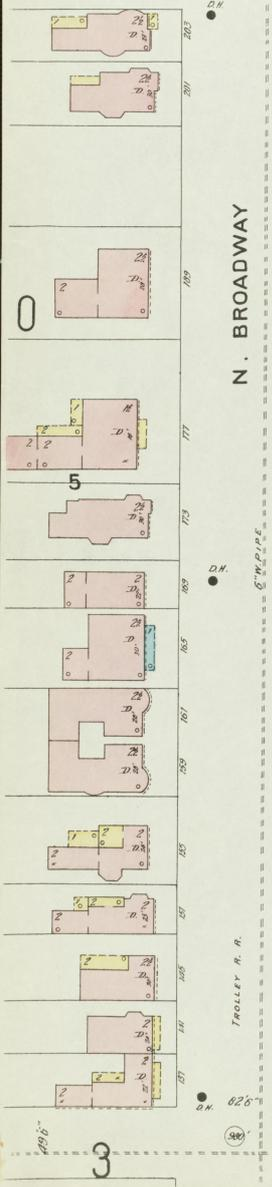


SEPT. 1896
LEXINGTON
KY

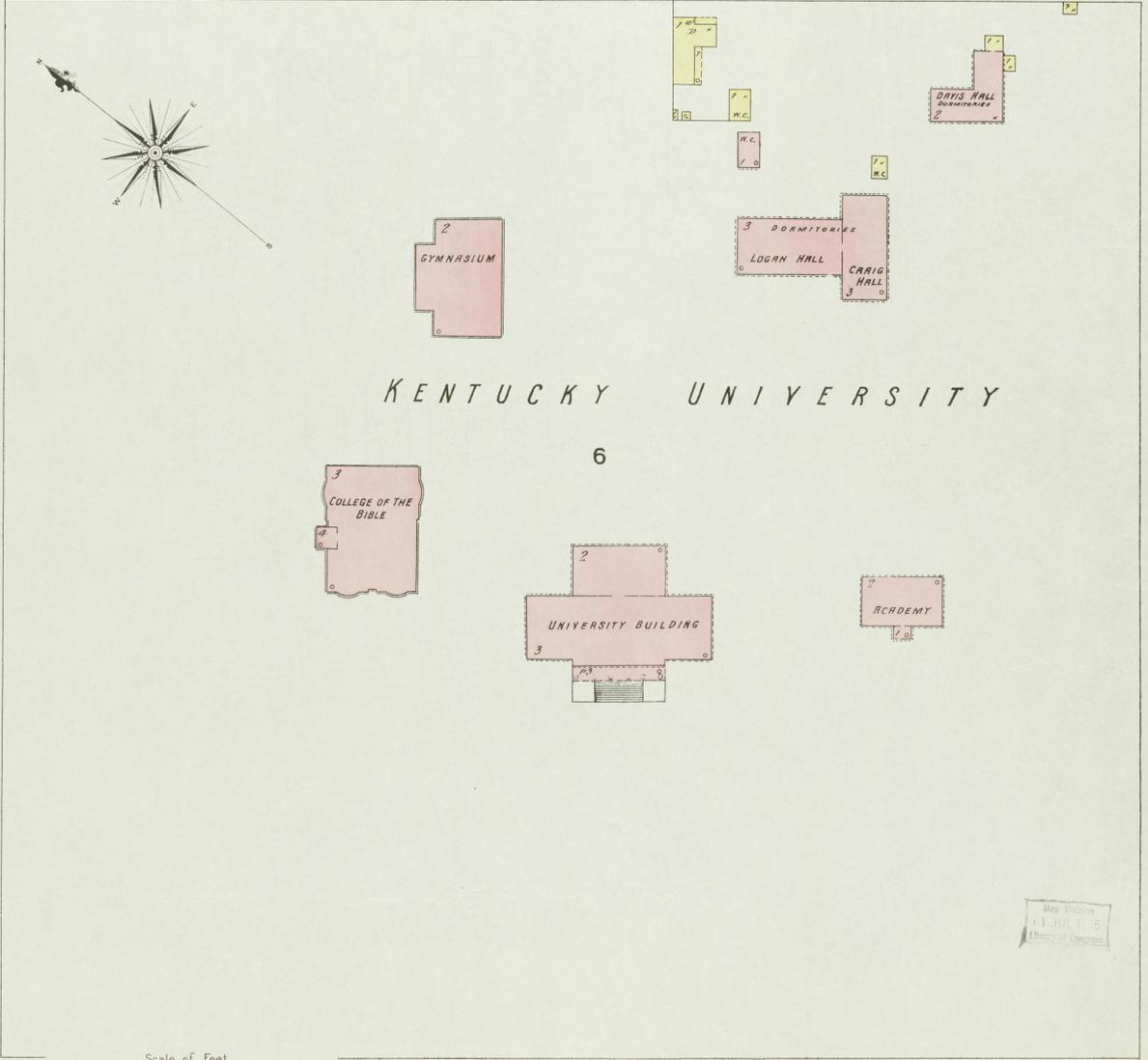


W. FOURTH

E. FOURTH



N. BROADWAY



KENTUCKY UNIVERSITY

Scale of Feet.

W. THIRD

E. THIRD

N. UPPER

Map Division
JUL 1915
Library of Congress

SEPT. 1896
LEXINGTON
KY

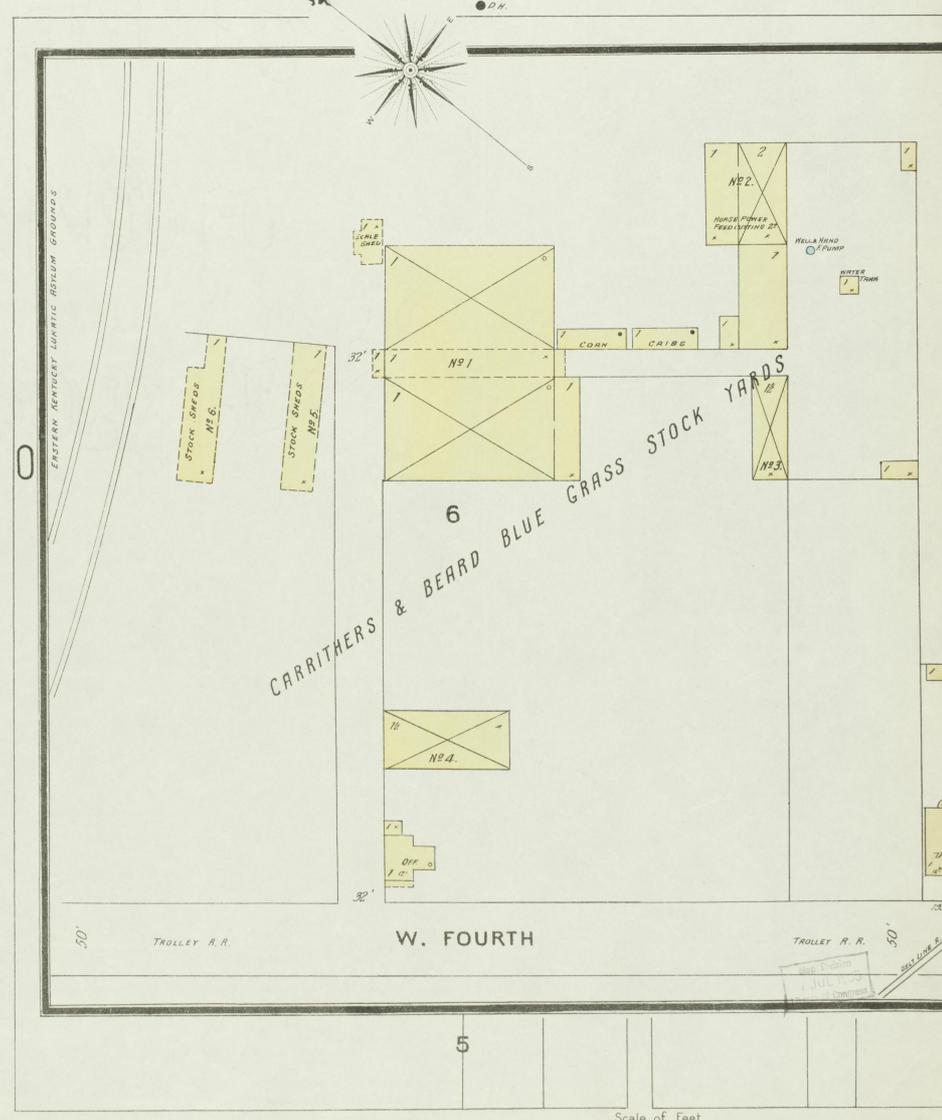
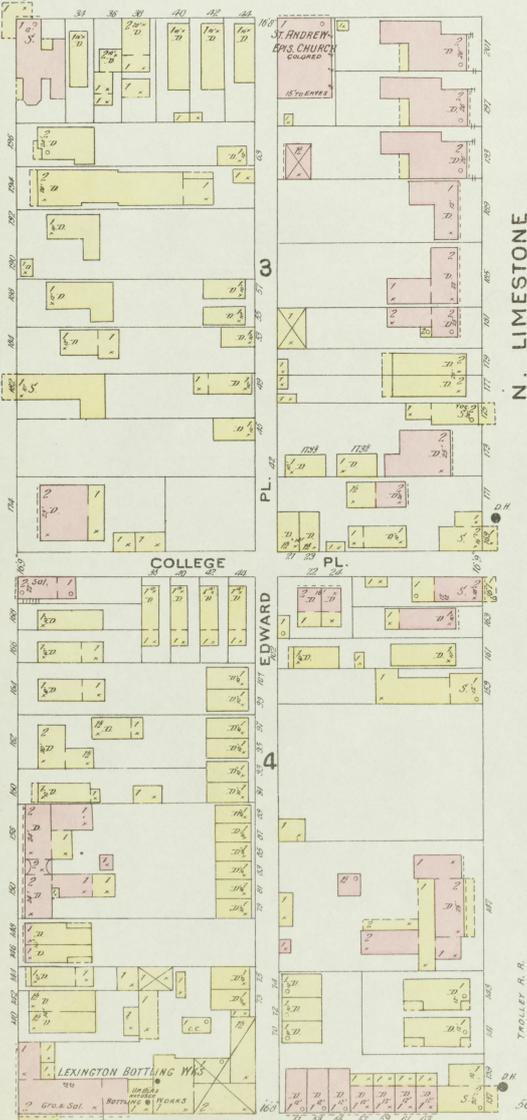
2



E. FOURTH


N. UPPER

N. LIMESTONE



W. FOURTH

E. THIRD 5



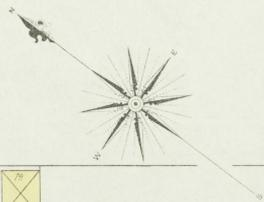
MADE BY ENGINEER
J. H. HARRIS
JULY 1896

0 W. THIRD

1

3

SEPT. 1896
LEXINGTON
KY



N. BROADWAY

4

W. SECOND

BRUCE


SYCAMORE

CHRISTIAN CHURCH
1870 ERECT

W. RAMLINGSBACH UNDERTAKER

R. T. THOMPSON LIBRARY

J. T. JACKSON
LUMBER YARD



9

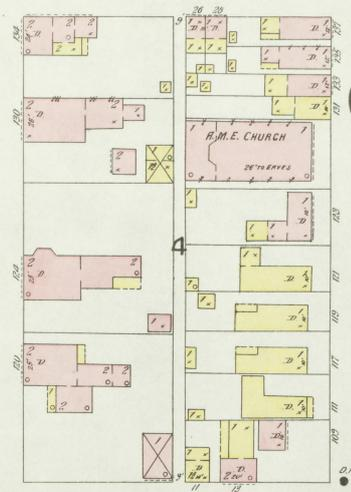
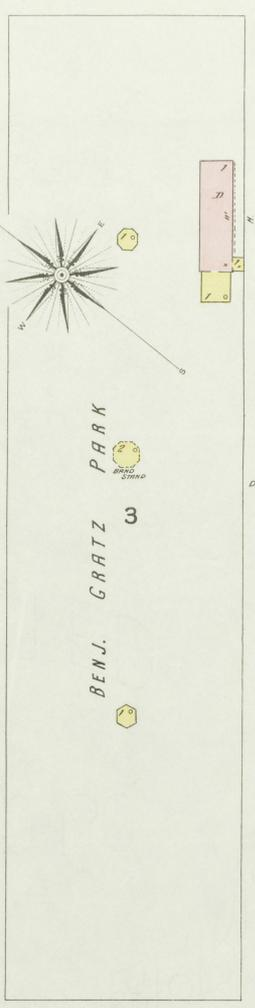
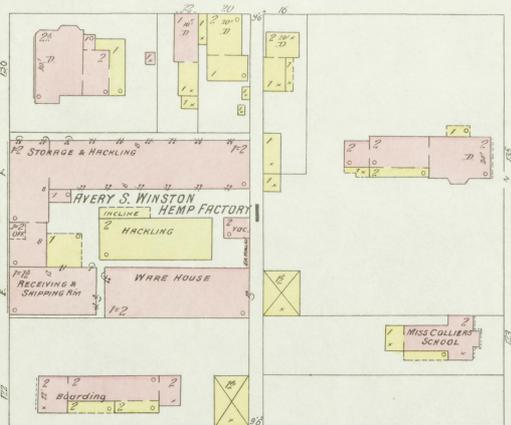
Trailer R.R.

824

SEPT- 1896
LEXINGTON
KY

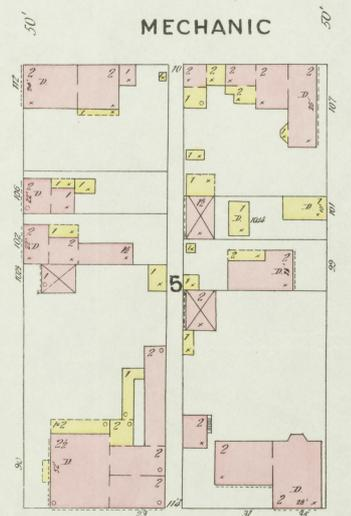
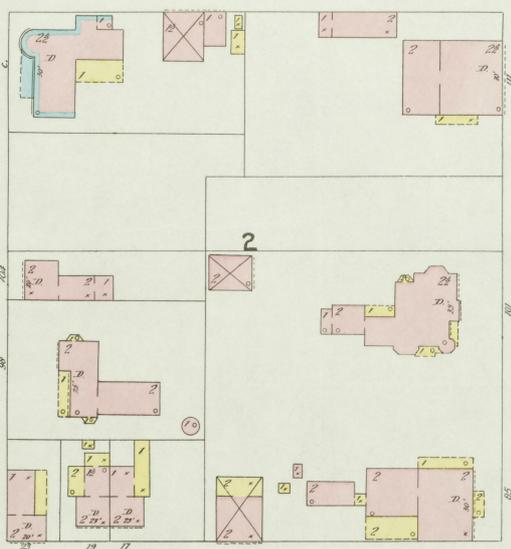
W. THIRD

E. THIRD



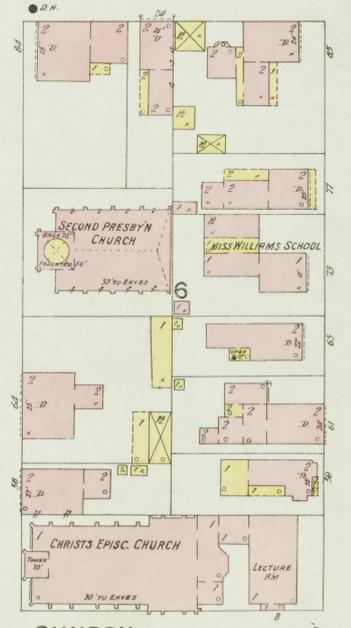
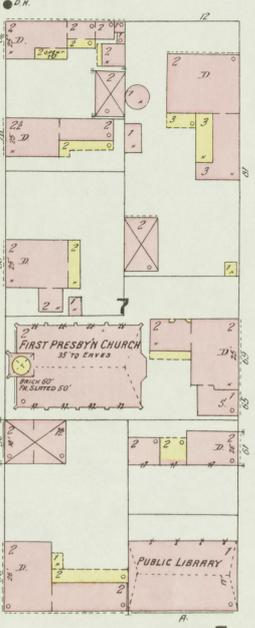
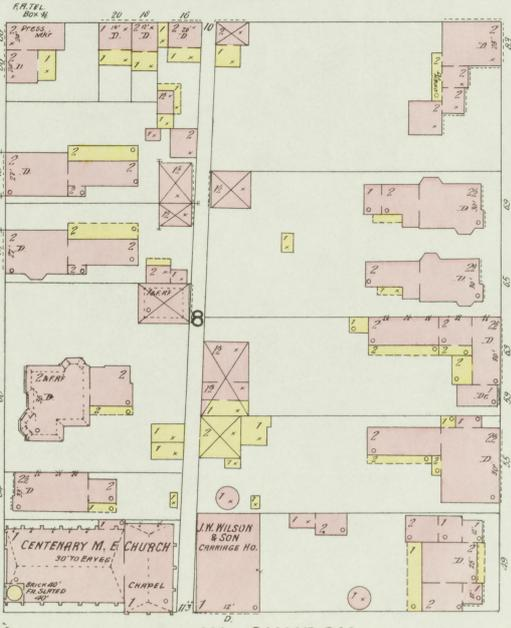
NEW

MECHANIC



W. SECOND


E. SECOND



W. CHURCH

E. CHURCH

10



N. BROADWAY

N. MILL

MARKET

N. UPPER

5

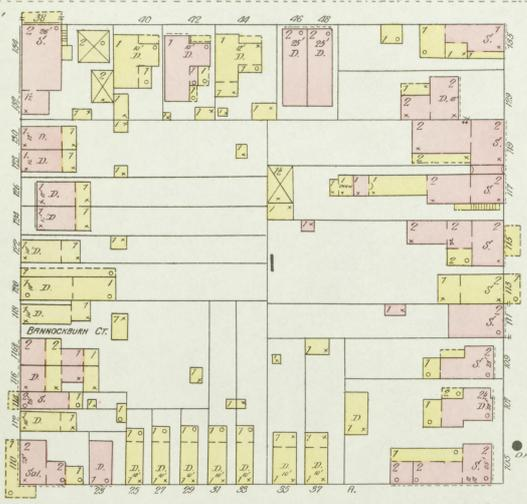
TABLET R. R.

TABLET R. R.

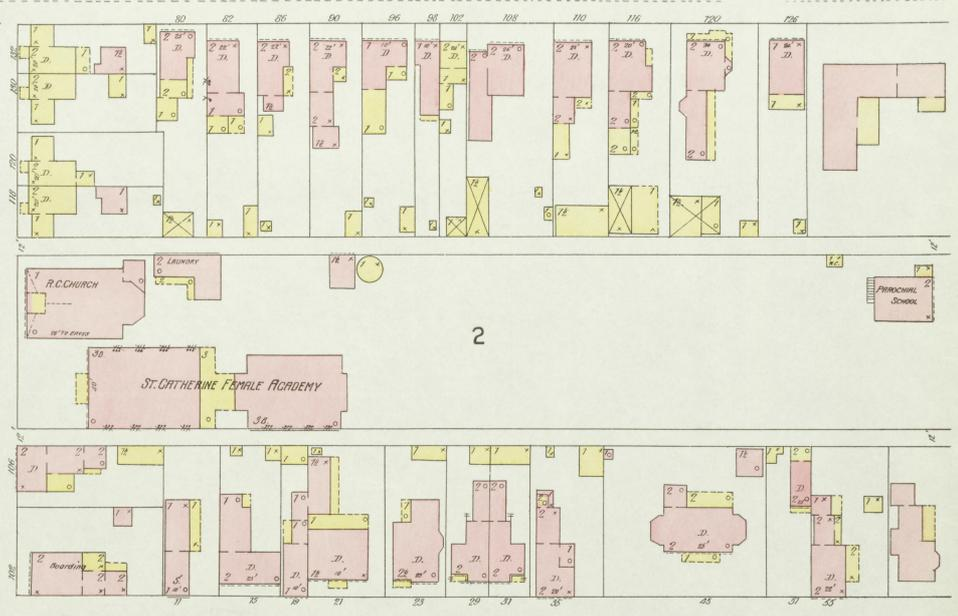
Map Station
No. 1-5
Library of Congress

2

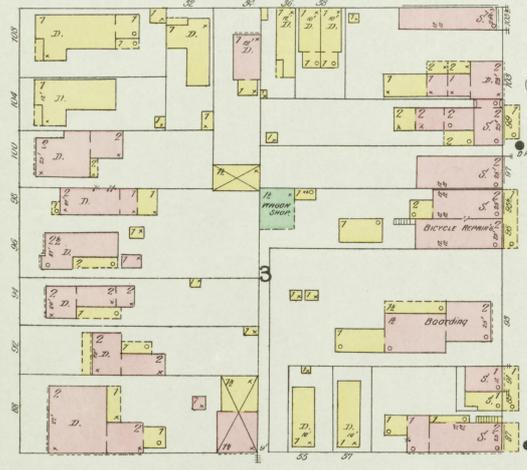
E. THIRD



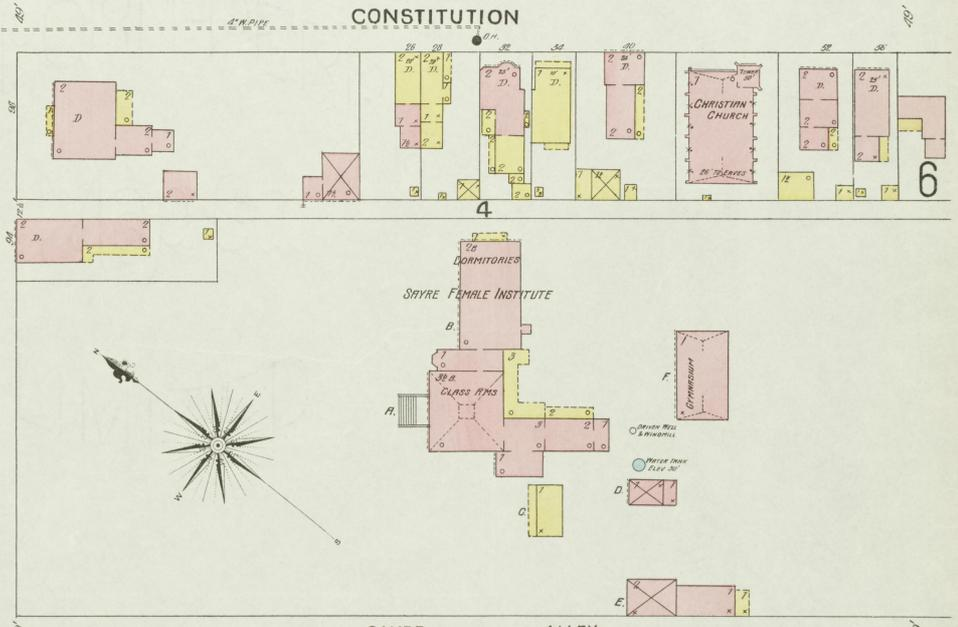
MECHANIC



2

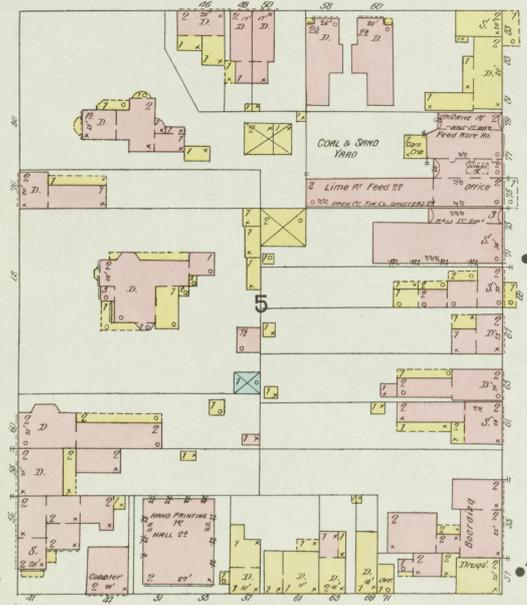


E. SECOND

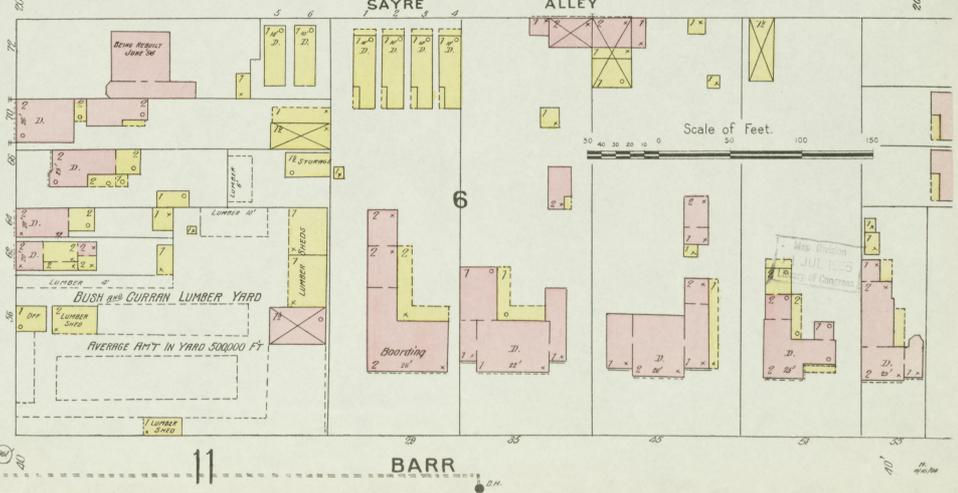


CONSTITUTION

4



E. CHURCH



SAYRE

ALLEY

6

11

BARR

N. UPPER

Scale of Feet.

Wm. H. Jones
JULIUS
City of Lexington

E. THIRD

SEPT. 1896
LEXINGTON
KY.

NOBLE ST.

SPRUCE

CONSTITUTION

WALNUT

WICKLIFF ST.

DEWEES

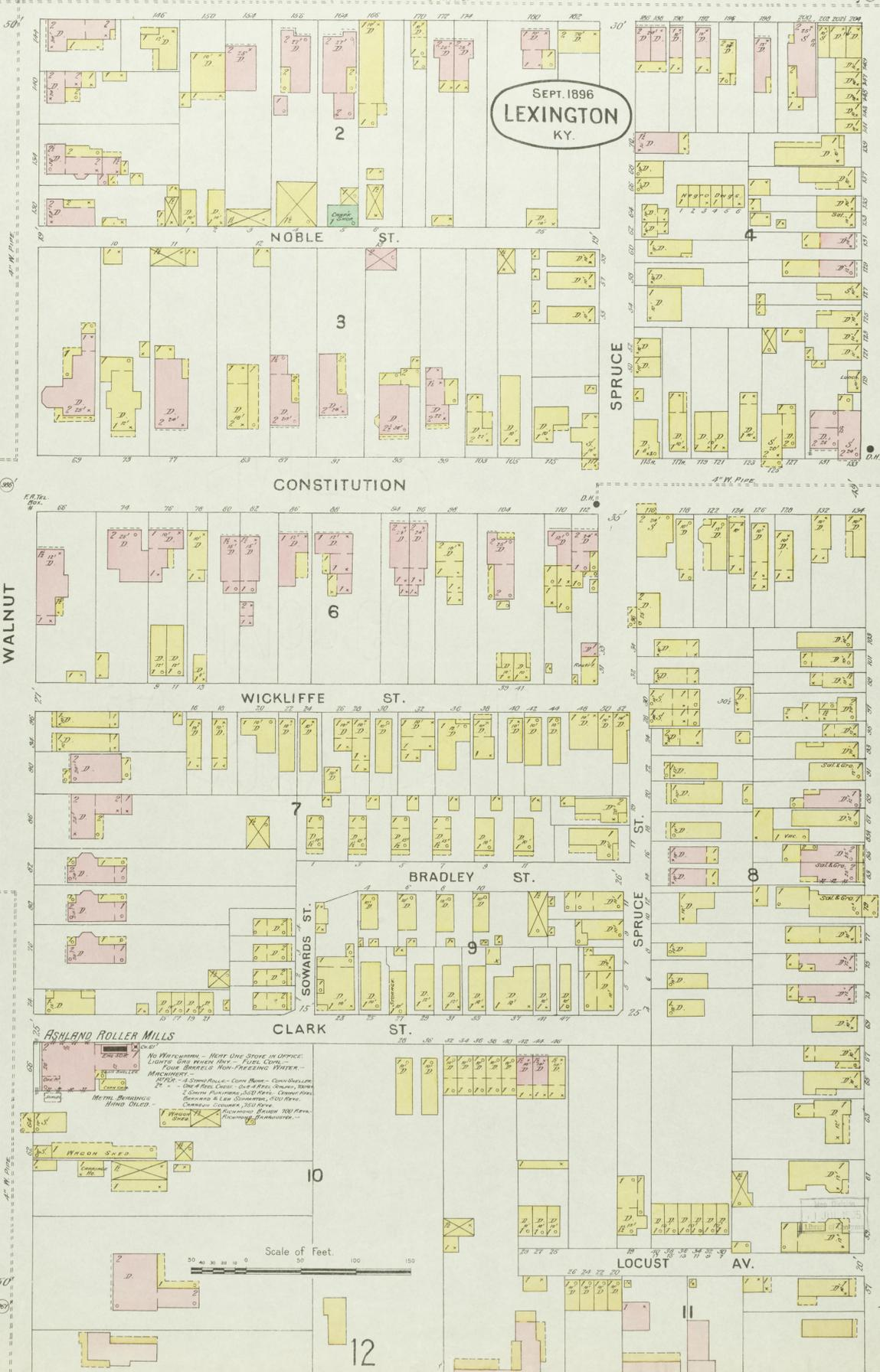

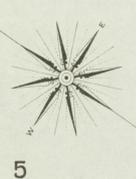
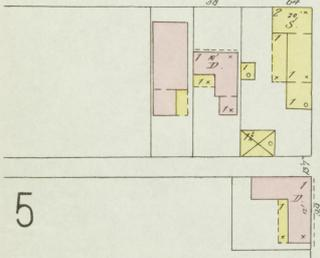
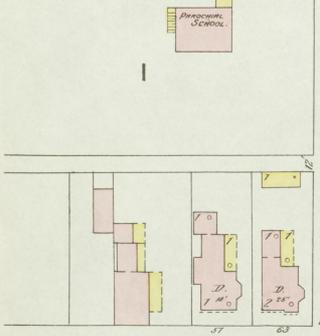
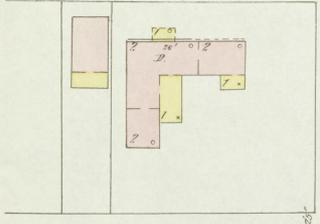
BRADLEY ST.

SPRUCE

CLARK ST.

ASHLAND ROLLER MILLS
No Watermark - Heat One Store in Office.
LARGE ONE WASH HOP - FINE COM.
TWO BARKS NON-FREEZING WATER.
MACHINE
MFLR - A Simple Roller - Corn Flour - Corn Meal
4" - One of Best - One of Best - One of Best
2 Stone Pulverizer, 500 Pans, One of Best
BARKER & LEE'S CORNERS, 500 Pans
CORNERS CORNER, 100 Pans
WAGON SHEET
METH. BARRING
HAND OILED

LOCUST AV.



SEPT. 1896
LEXINGTON
KY

7

COLEMAN

OHIO

CHESTNUT

E. THIRD

VERNIER AV.

GUNN

DEWEES

CONSTITUTION

(TRILBY AV.)

CORRAL

MEGOWAN

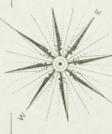
WILSON

E. SHORT ST.


13

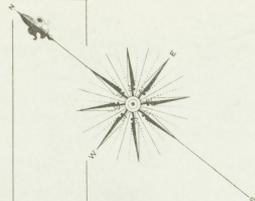
14

Map Division
JUL 1895
Library of Congress


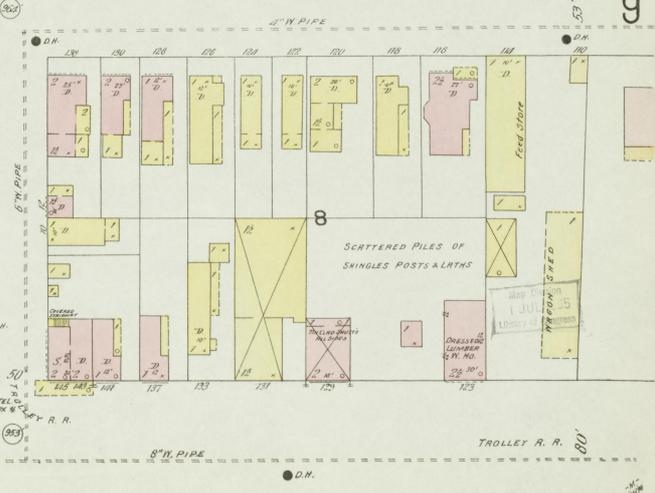

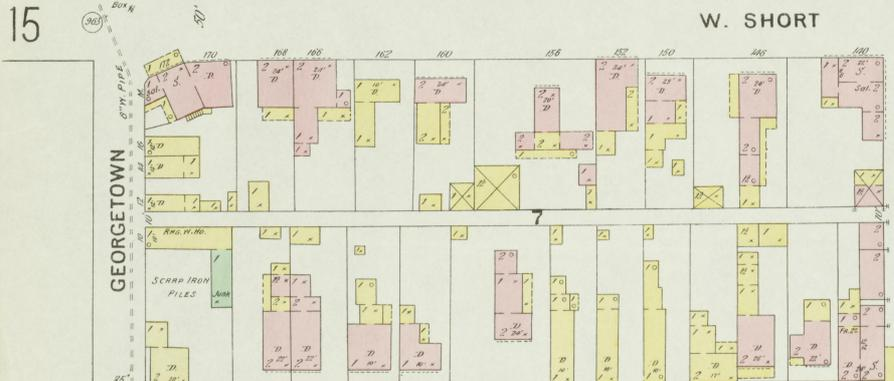
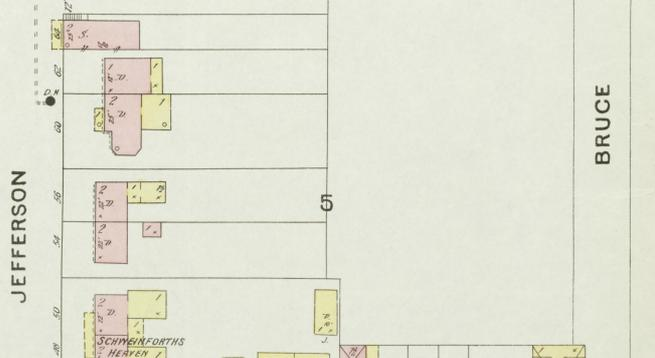
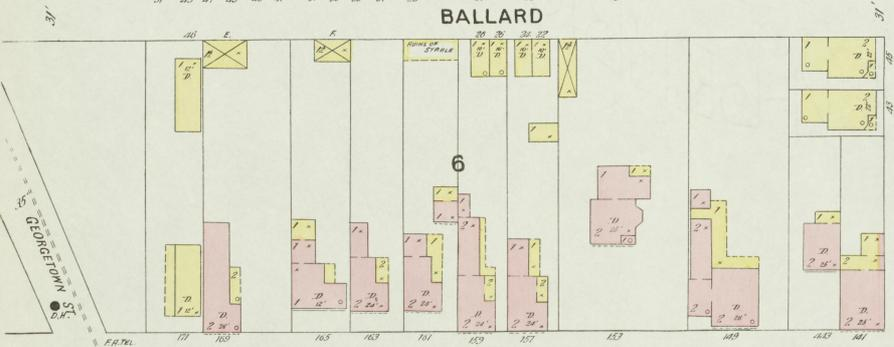
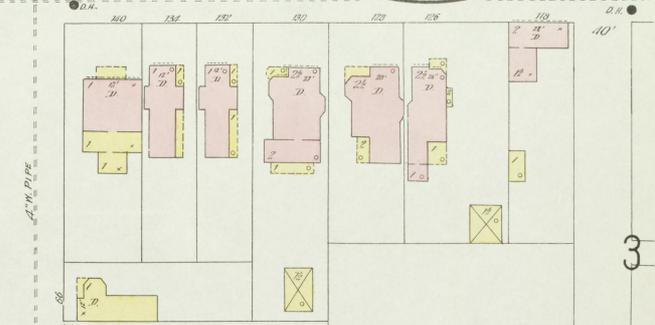
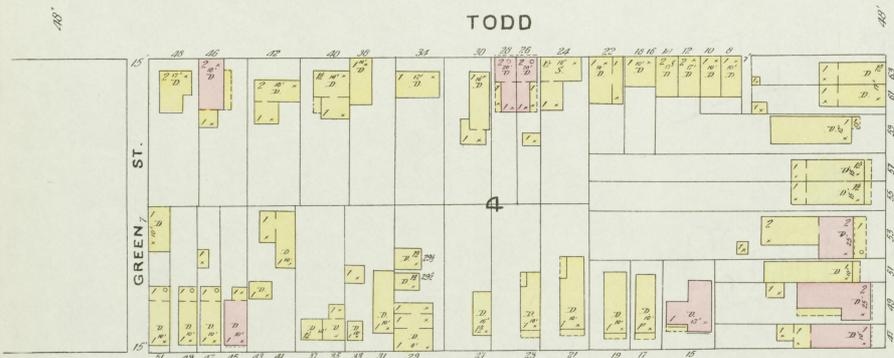
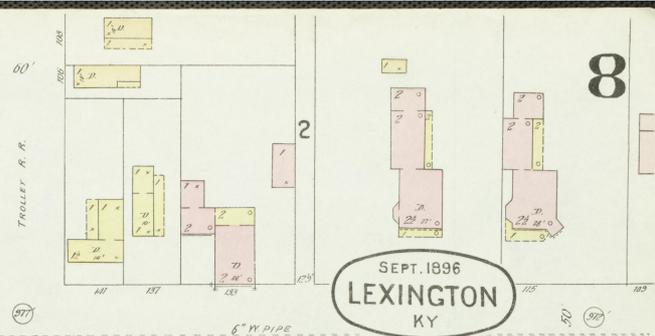
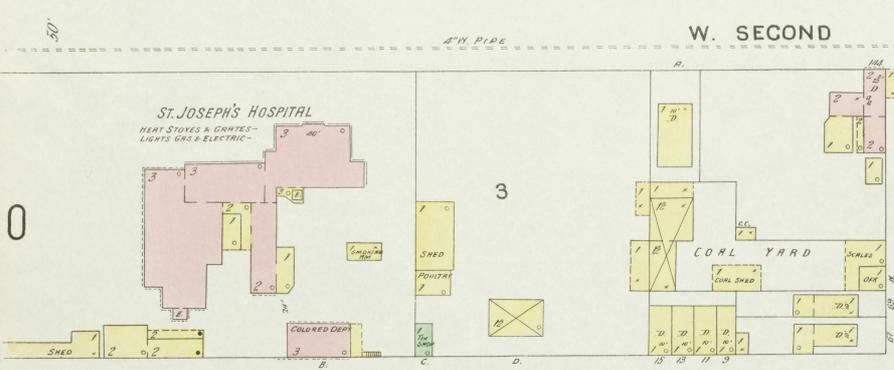


Scale of Feet.

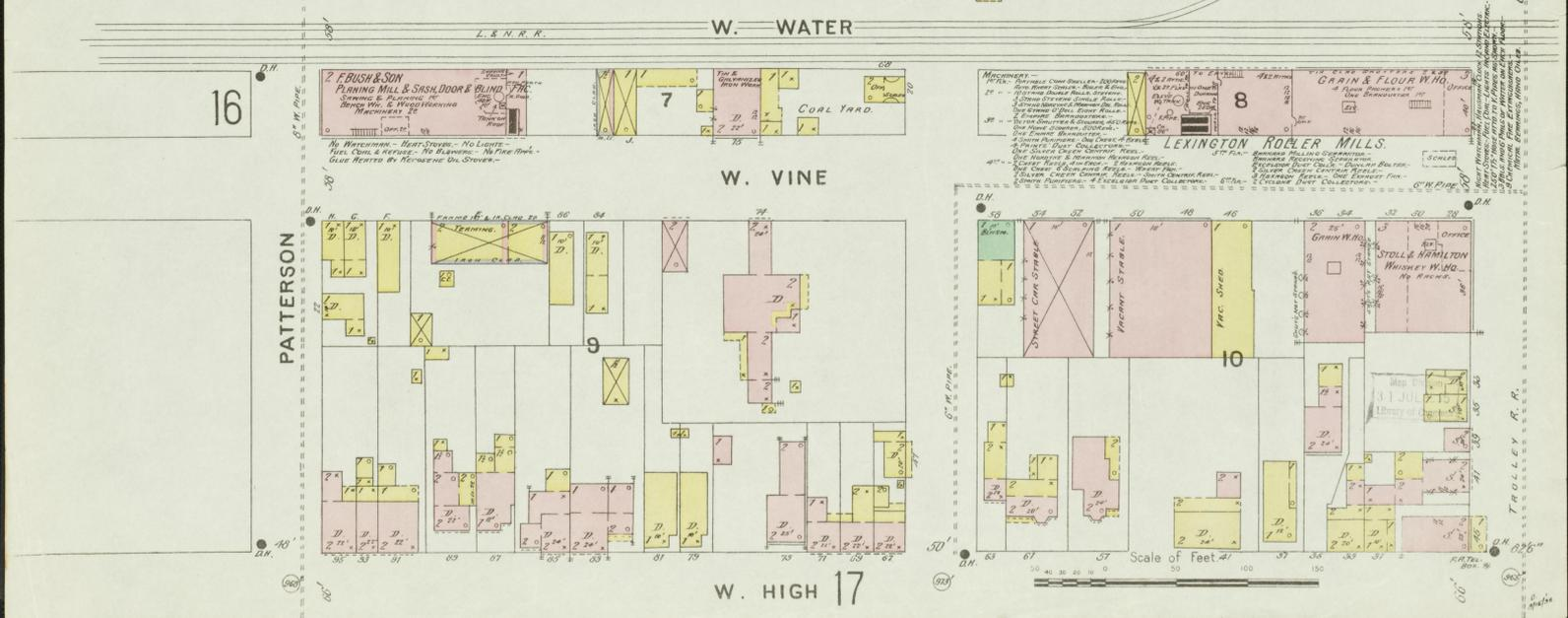
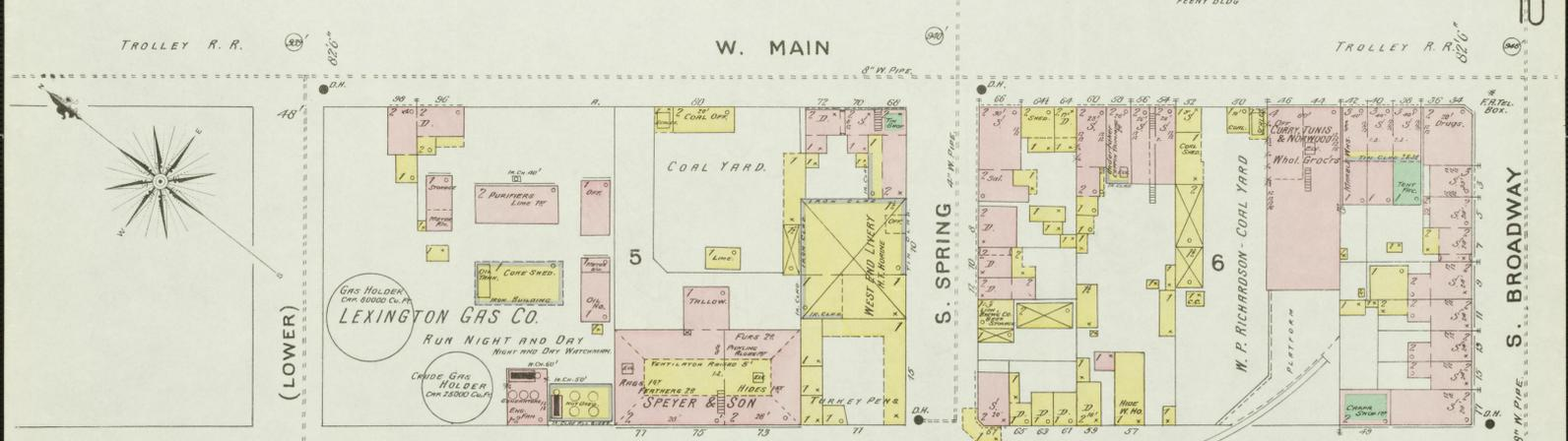
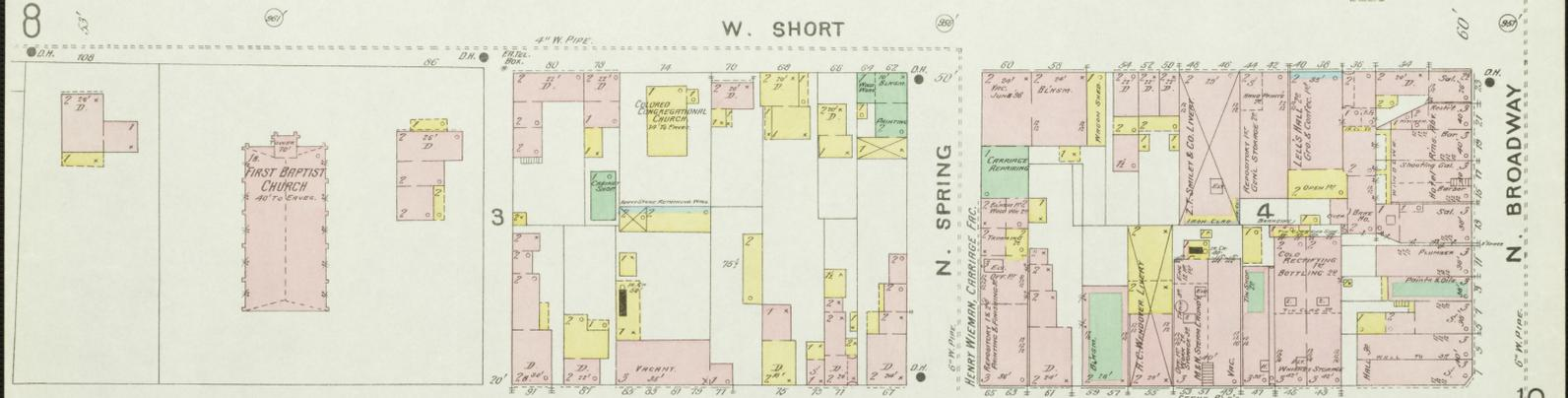
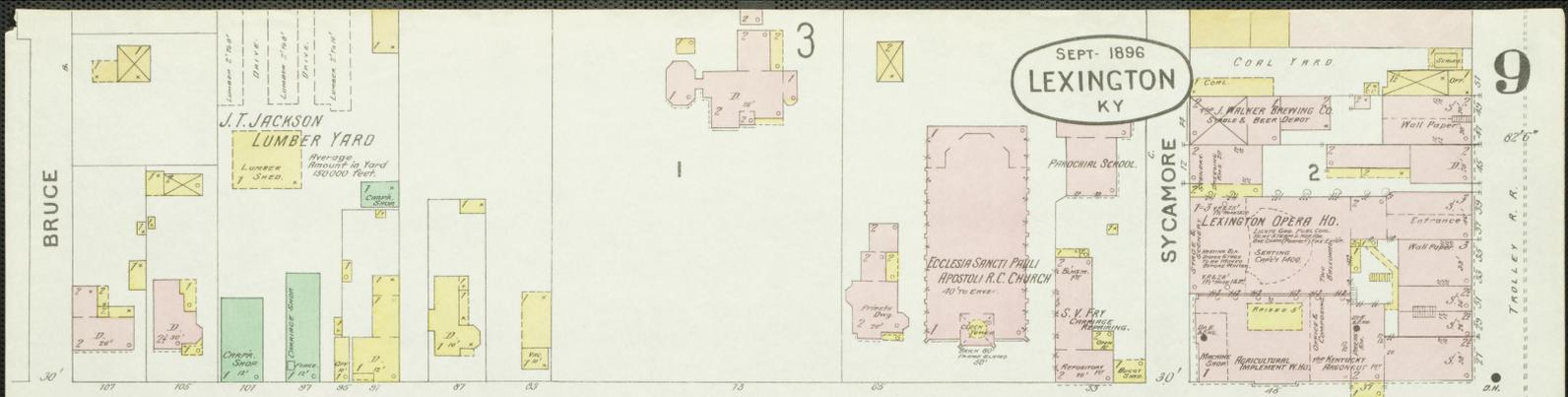


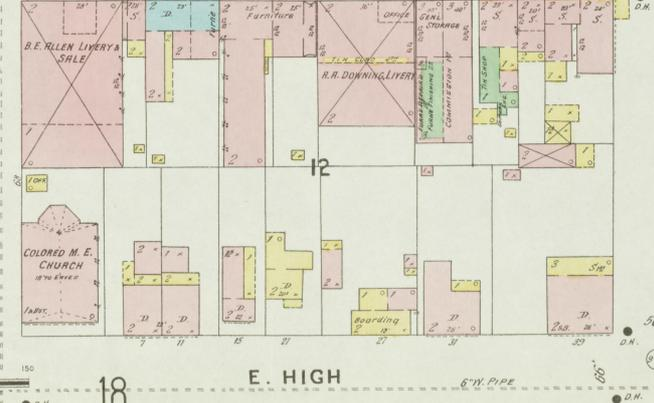
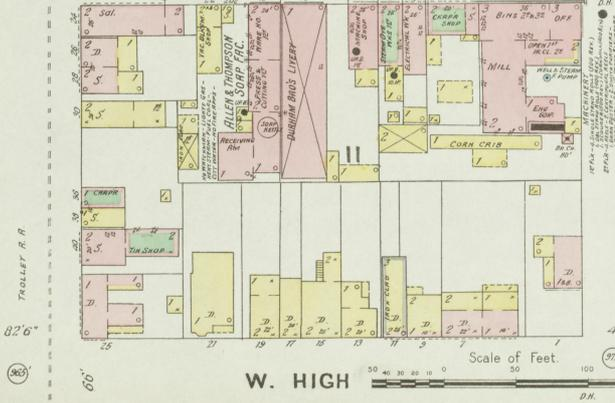

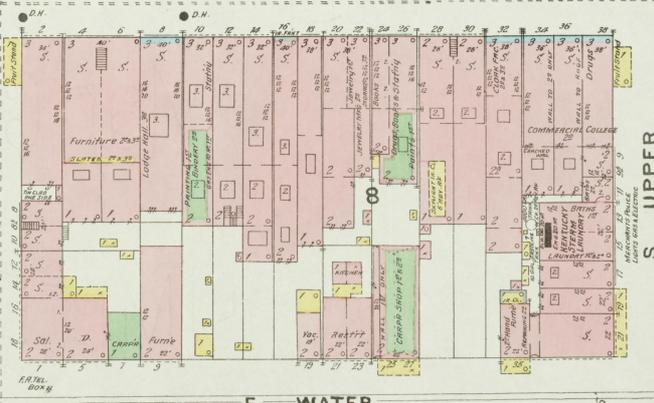
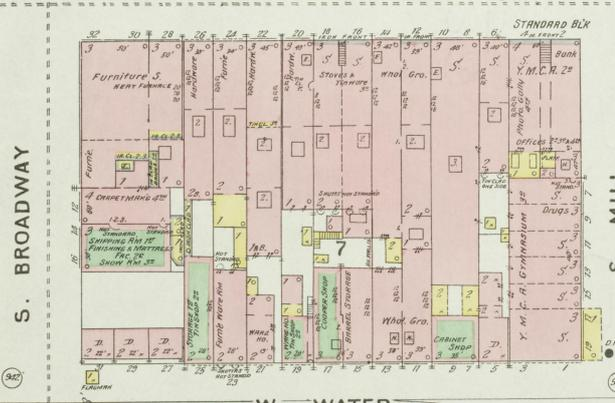

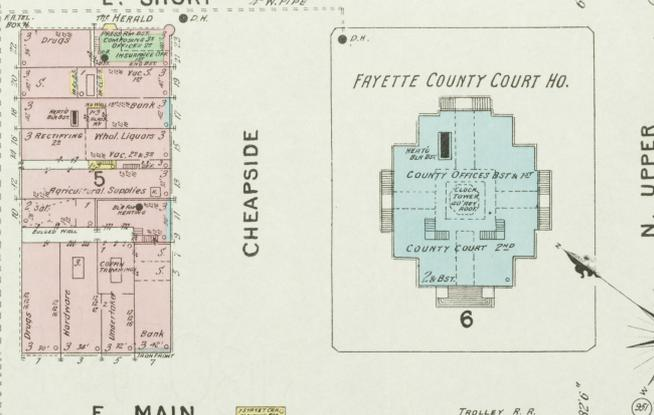
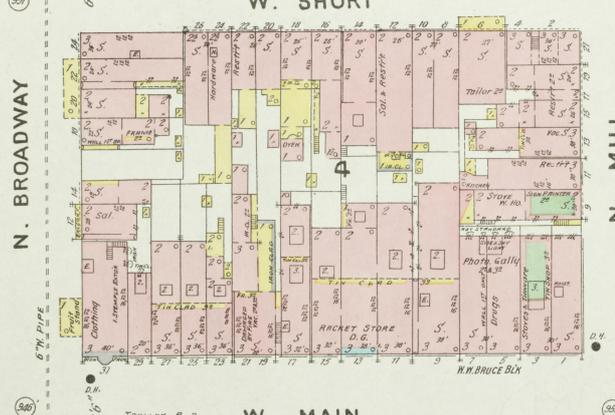
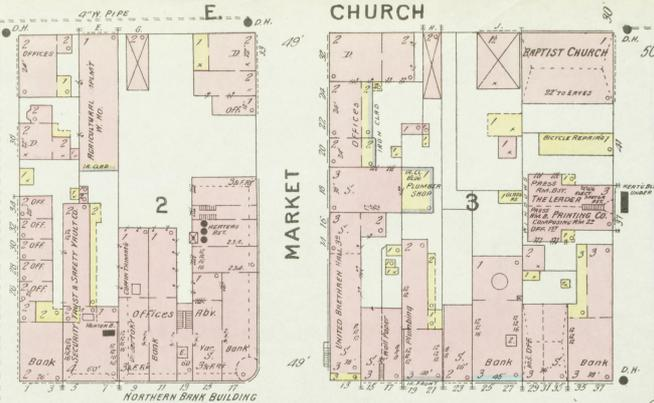
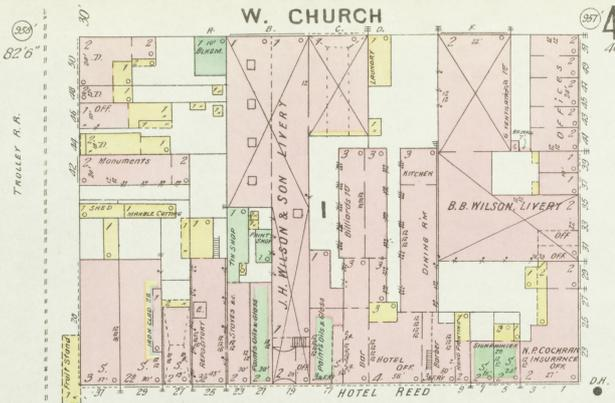


SEPT. 1896
LEXINGTON
KY



W. MAIN
16

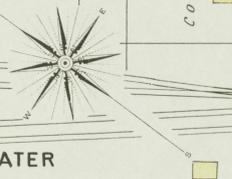
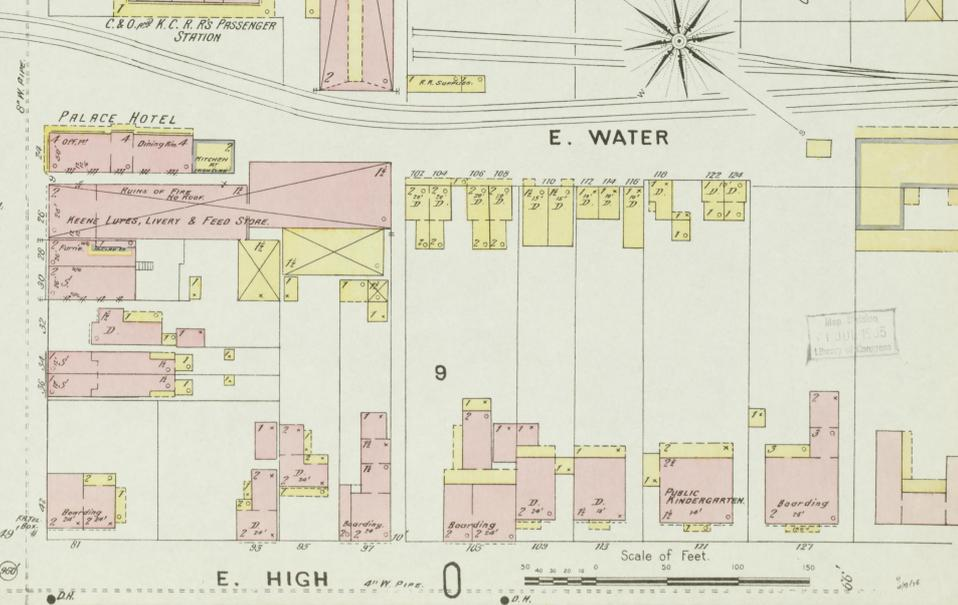
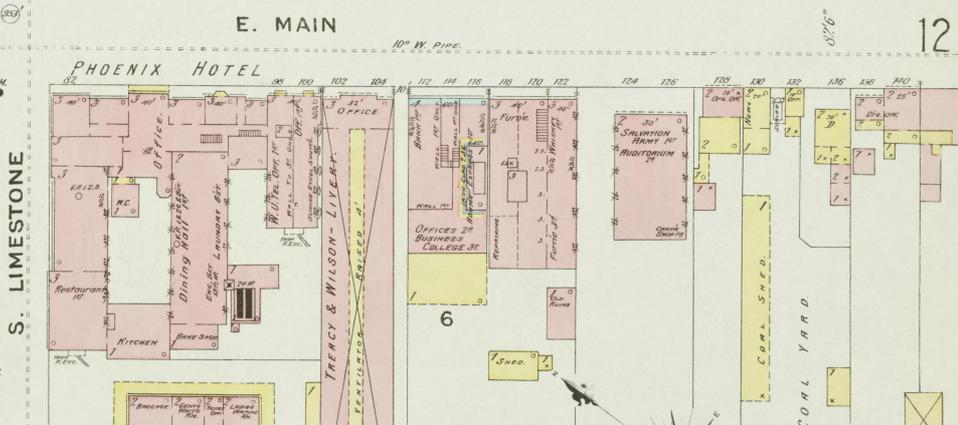
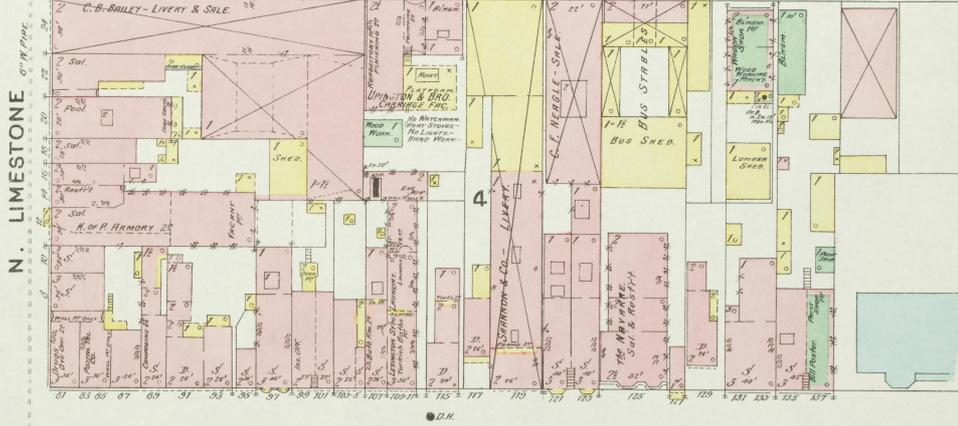
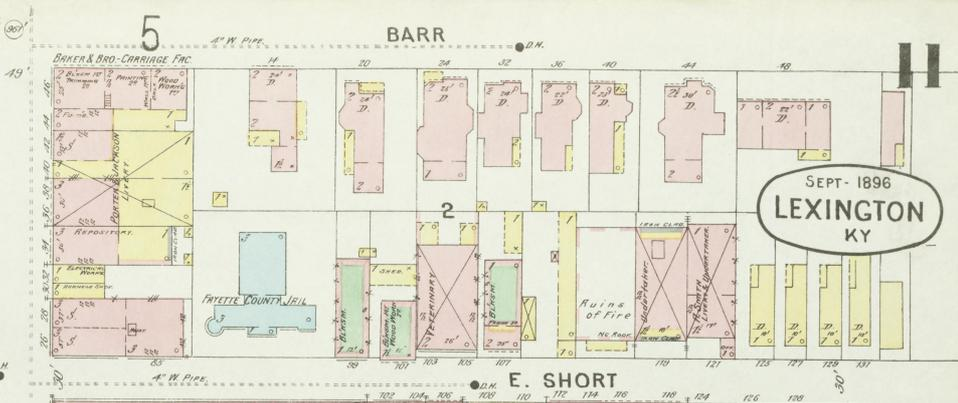
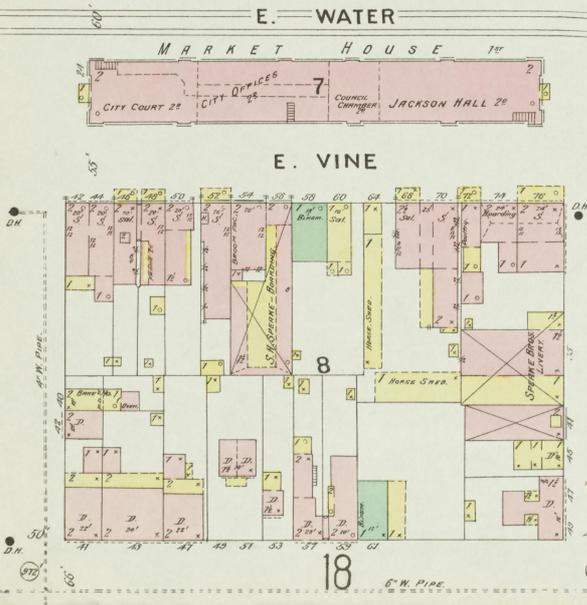
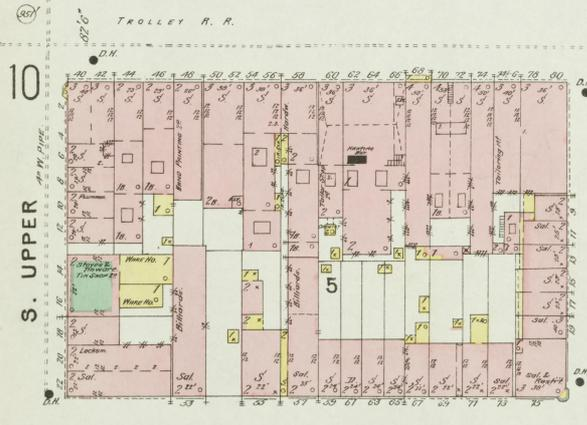
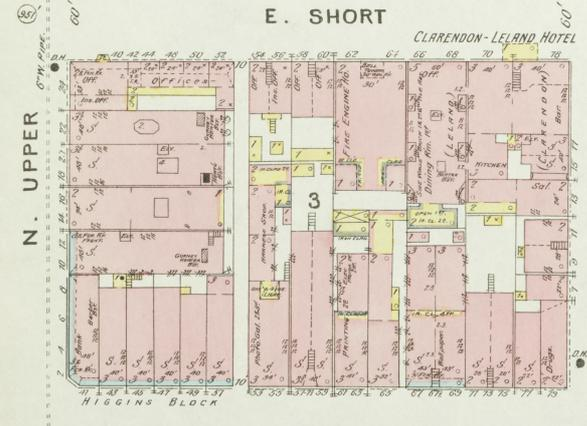
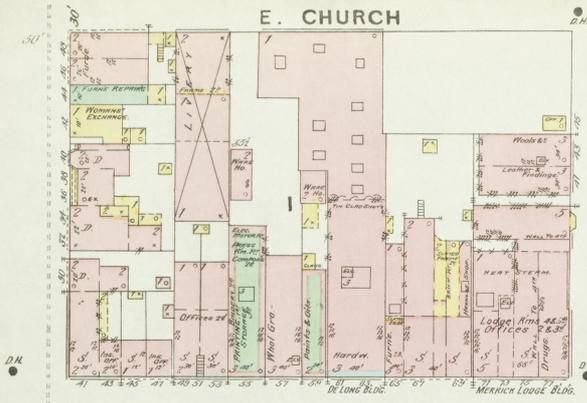




Scale of Feet
0 10 20 30 40 50 60 70 80 90 100

Map drawn
JULY 1-1895
Library of Congress

SEPT. 1896
LEXINGTON
KY



BARR

6

12

SEPT. 1896
LEXINGTON
KY

CENTRAL CHRISTIAN CHURCH
HEAT, FURNACES
SUNDAY SCHOOL
ROOMS

E. SHORT

WALNUT

MORTON PUBLIC SCHOOL
No. 1

4

DEWEES

U.S. CUSTOM HOUSE AND
POST OFFICE

11

E. MAIN

13

E.R. SPOTWOOD & SON PLANING MILL & LUMBER YARD

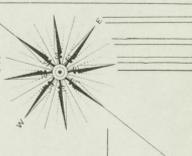
5

6

C. & O. R. R. FREIGHT DEPOT

PHOENIX WOODEN MILLS
D. ALLOID & SONS

E. WATER



LAYERS

7

8

E. HIGH

Scale of Feet

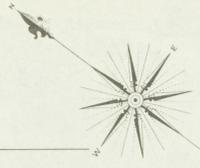


6

12

14

0



7

WILSON

E. SHORT

E. SHORT

E. MAIN

MEGOWAN (TRILBY AV.)

DEWEES

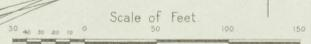
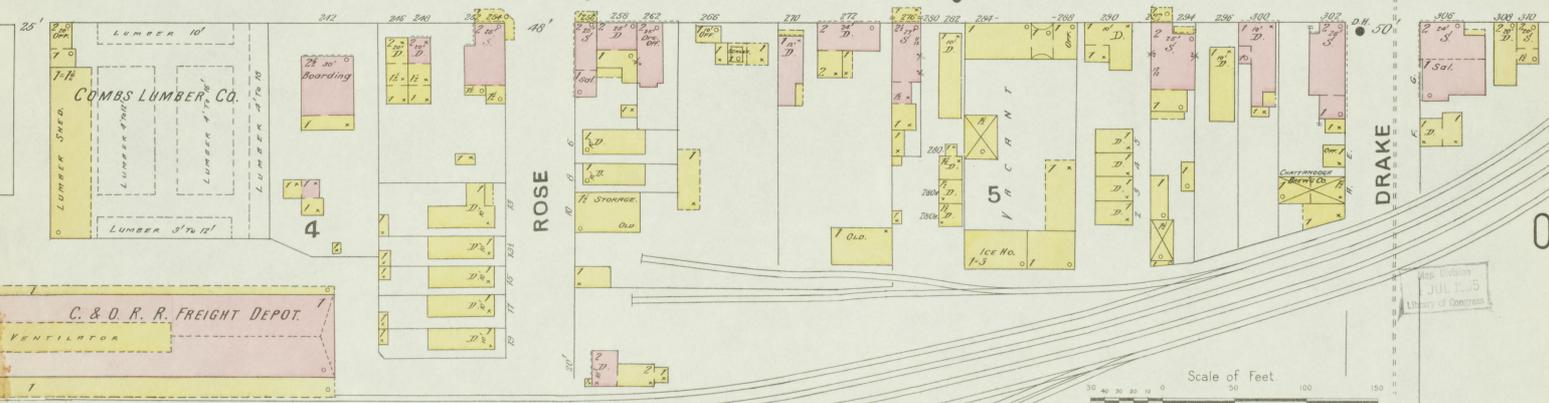
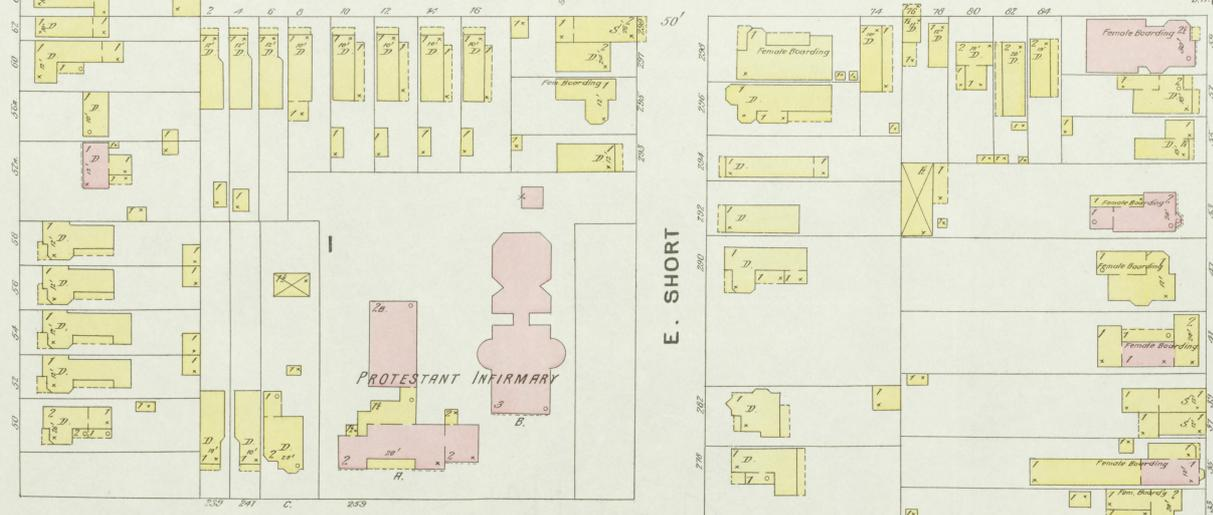
E. SHORT ST.

LOCUST AV.

TROLLEY R. R.

TROLLEY R. R.

DRAKE



Map Division
JUL 1895
Library of Congress

13 MEGOWAN (TRILBY AV.)

7 14

SEPT-1896
LEXINGTON
KY

13

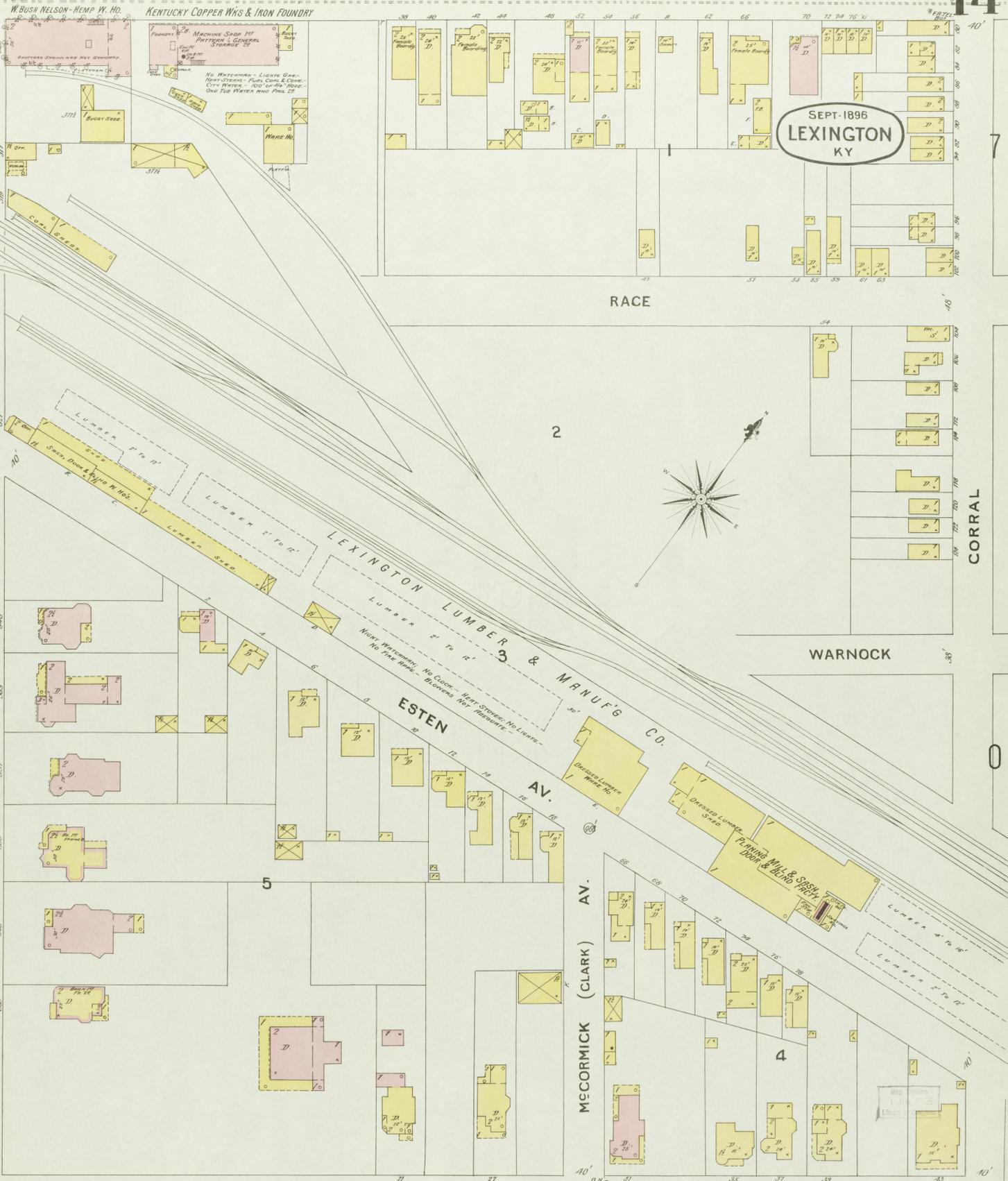
7

TROLLEY R. R.

E. MAIN

TROLLEY R. R.

80'




Scale of Feet.

FOREST AV.

0

SEPT - 1896
LEXINGTON
KY



PAYNE

W. SHORT

GEORGETOWN

W. MAIN

23

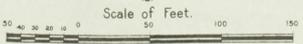
W. THIRD

BYRNES & LEWIS
GRAIN & COAL

LEXINGTON WALL PAPER CO.

No. in Operation Aug. 96.
No. Watchman - No Fire Alarm.

Situated 1/2 Miles N.W. of Court Ho.



8

9

16


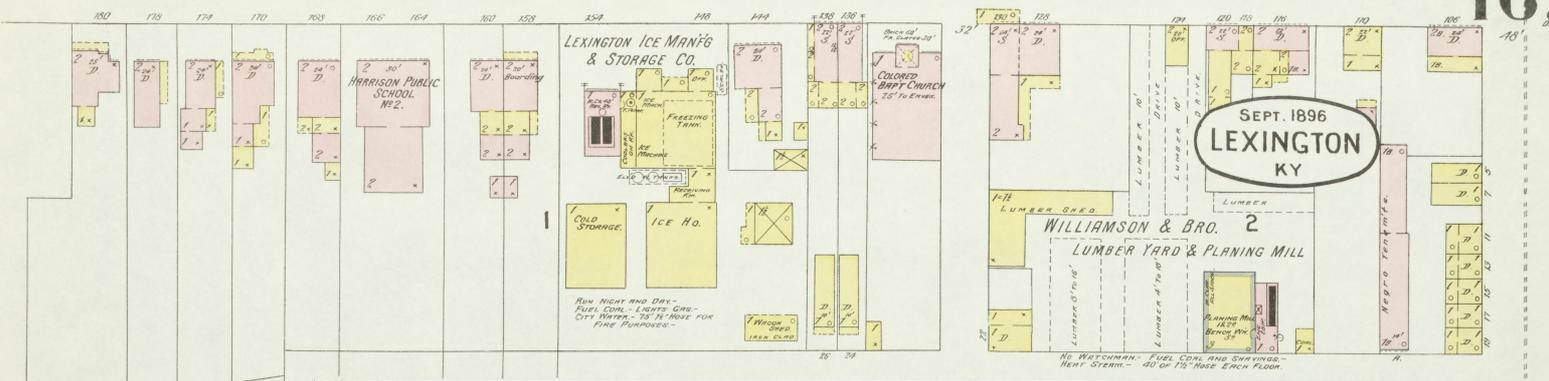
W. MAIN

TROLLEY R. R.

8" W. PIPE

50'

10'



0

5

W. VINE

9

(LOWER)

PATTERSON

17

8

11

10

9

6

15'

50'

W. HIGH 9

SEPT. 1896
LEXINGTON
KY.

17

16

S. PATTERSON (LOWER)

S. SPRING

BROWN

S. BROADWAY

18

19

W. MAXWELL

PLEASANT GREEN
BAPT. CHURCH

DUNAWAY ST.

21

4

5

6

7

20

Scale of Feet.

82'6"



S. 17 BROADWAY

18

SEPT. 1896
LEXINGTON
KY

W. MAXWELL

W. HIGH

10

S. MILL

DUDLEY SCHOOL NPS

M. E. CHURCH

E. MAXWELL

E. HIGH

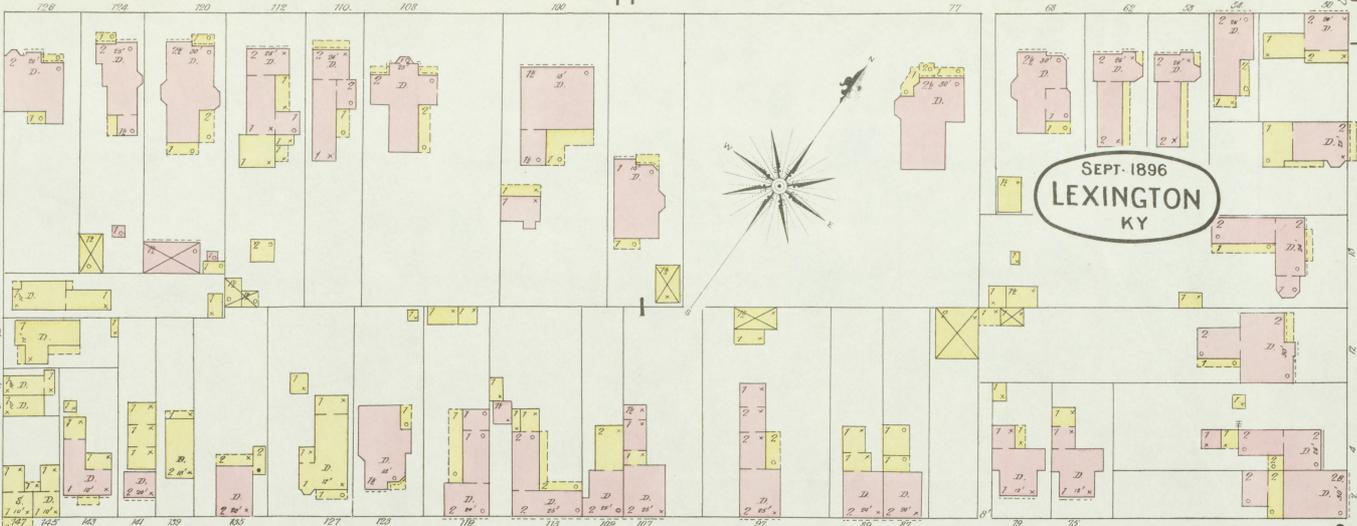
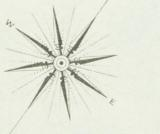

S. UPPER

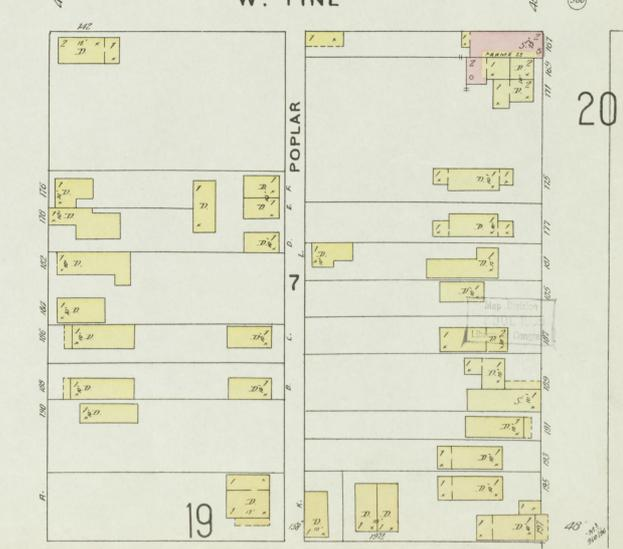
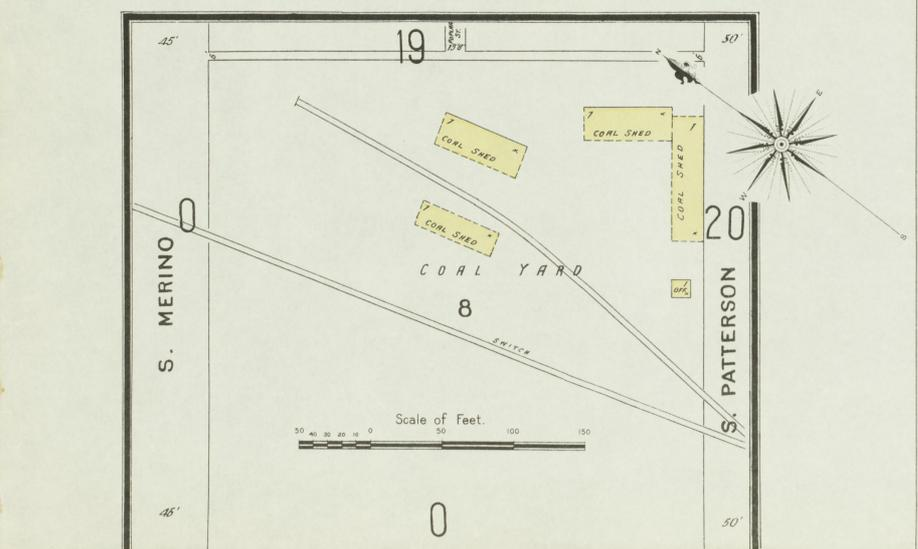
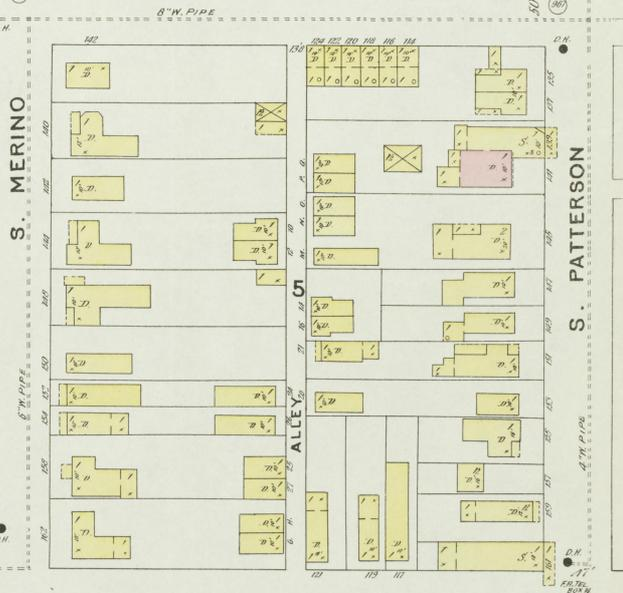
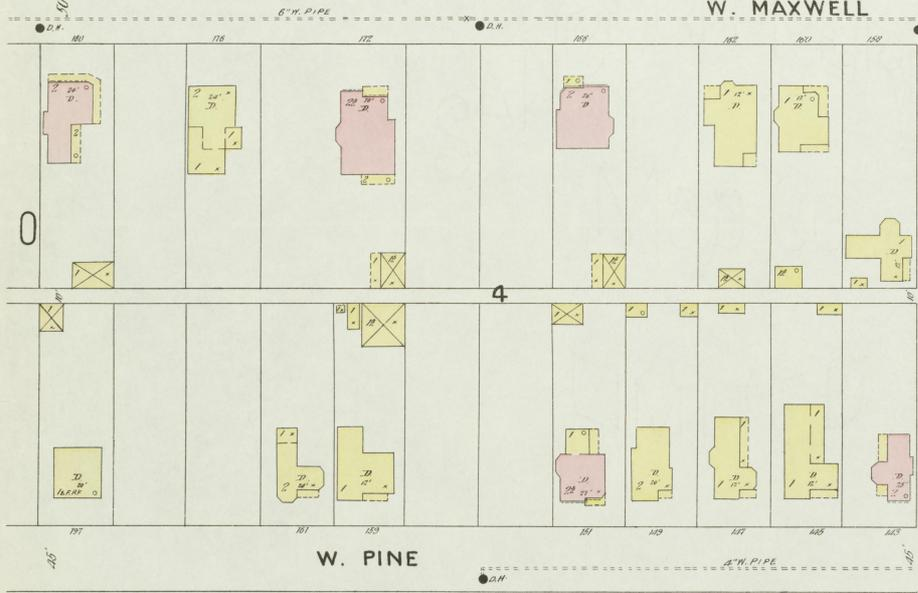
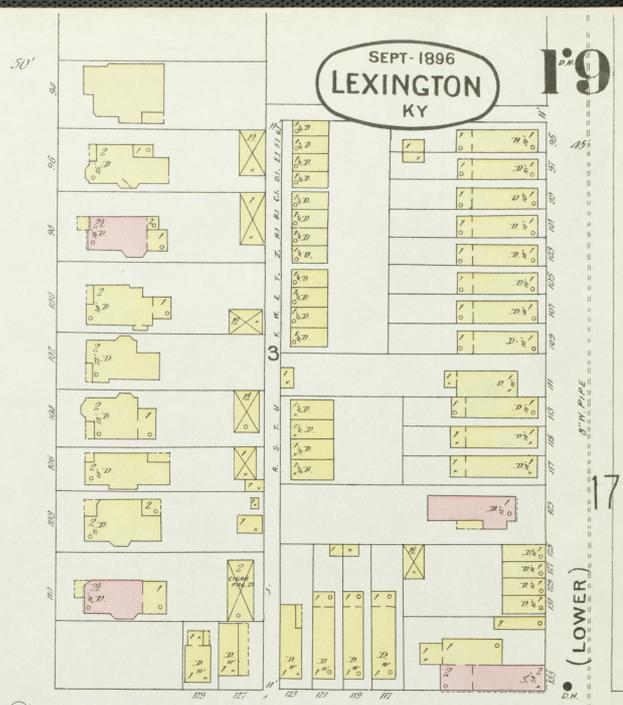
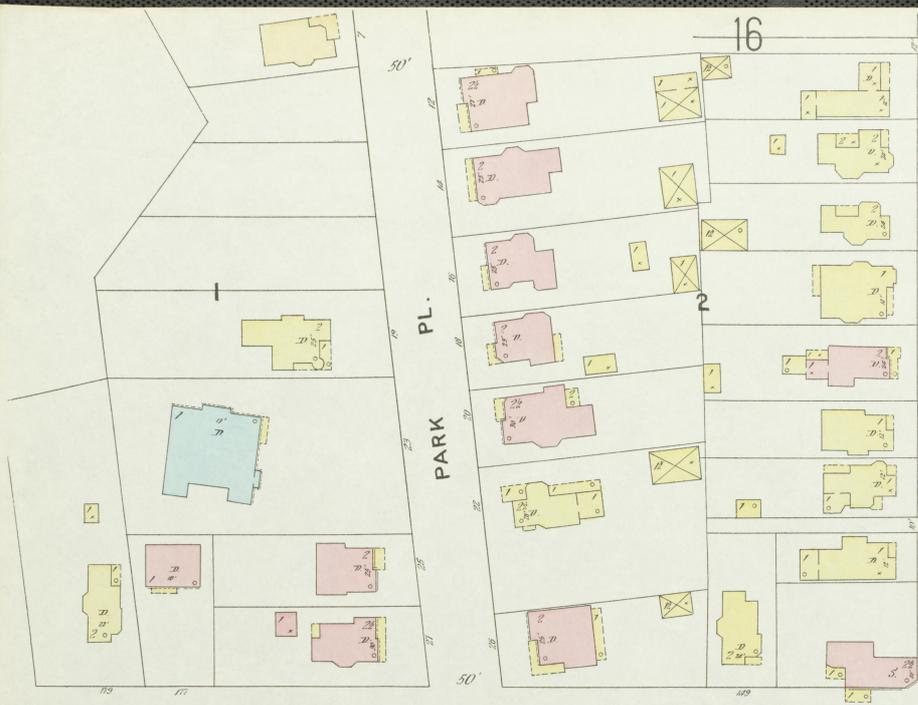
22

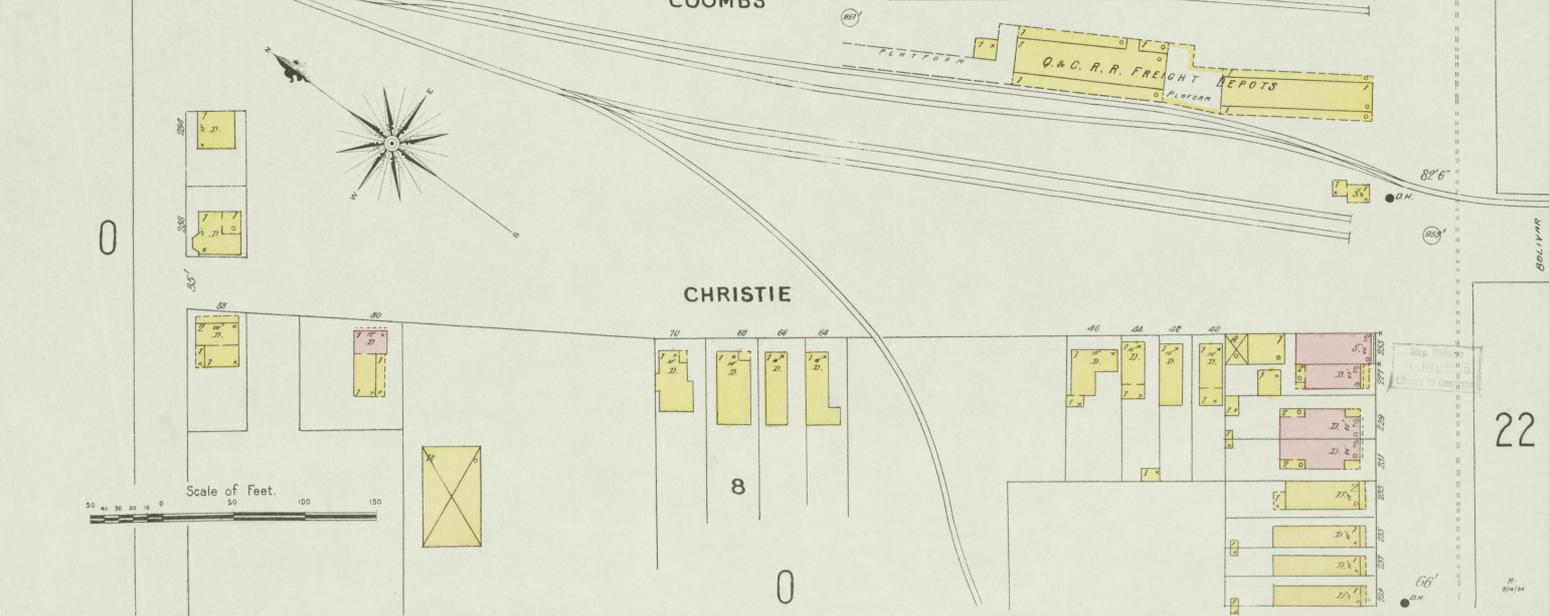
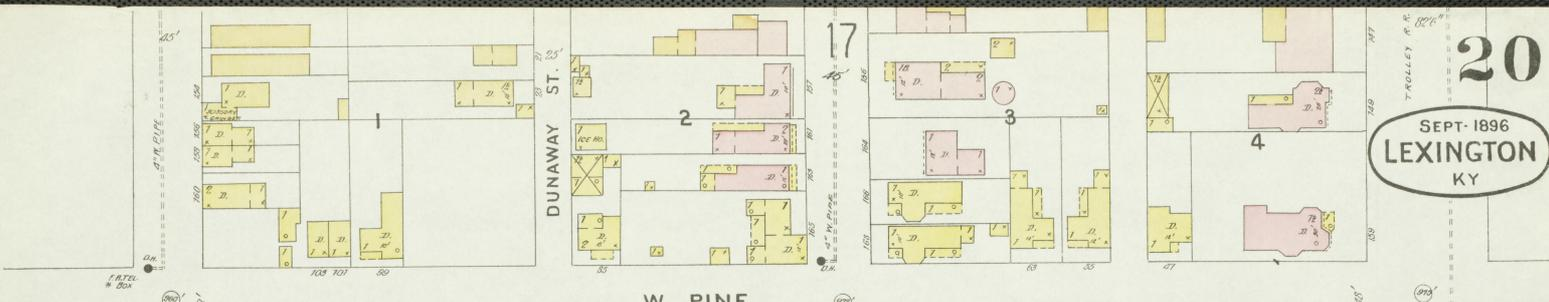
11

S. LIMESTONE

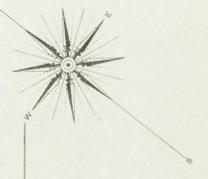
Scale of Feet







SEPT. 1896
LEXINGTON
KY

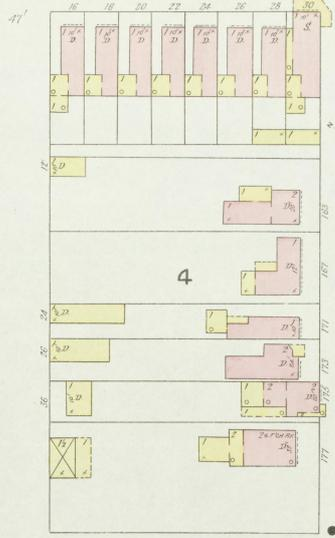
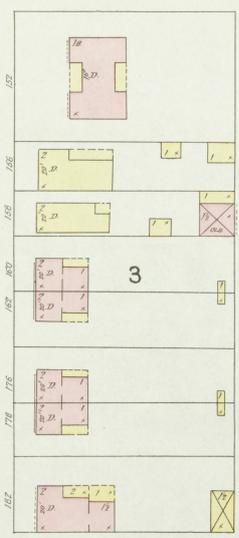
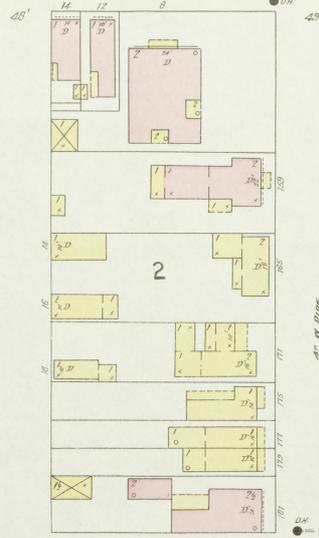
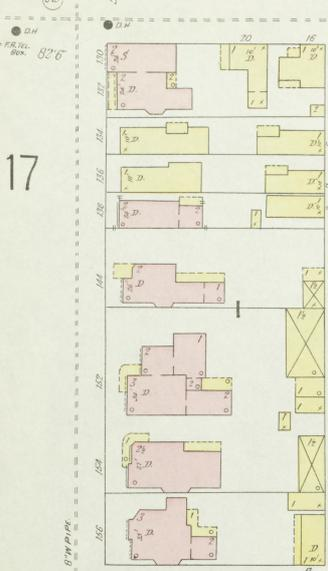


W. MAXWELL

18 E.

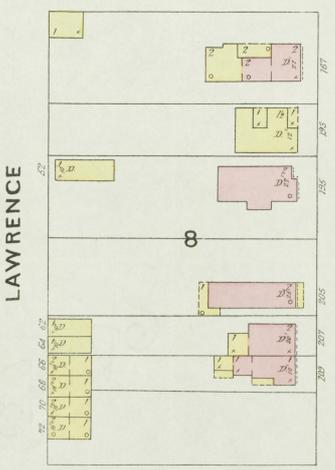
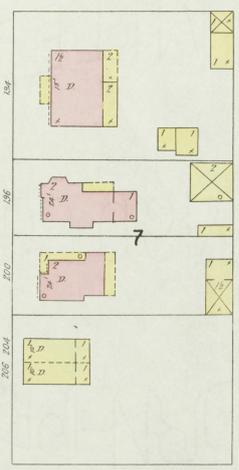
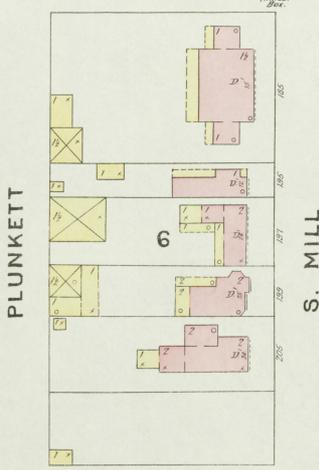
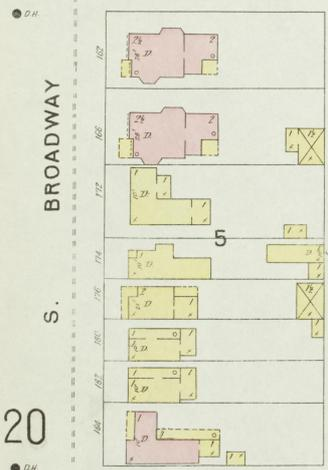
MAXWELL

17



W. PINE

E. PINE



22

BROADWAY

PLUNKETT

S. MILL

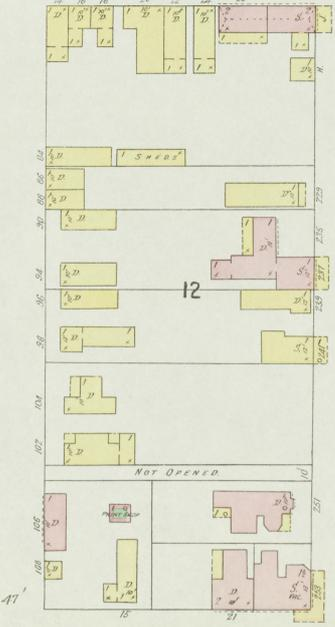
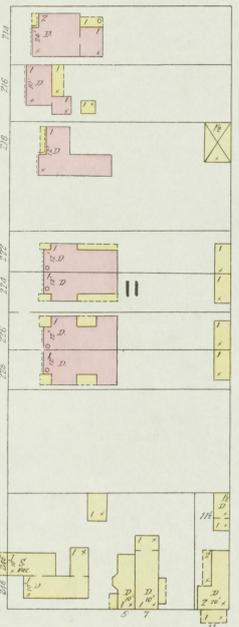
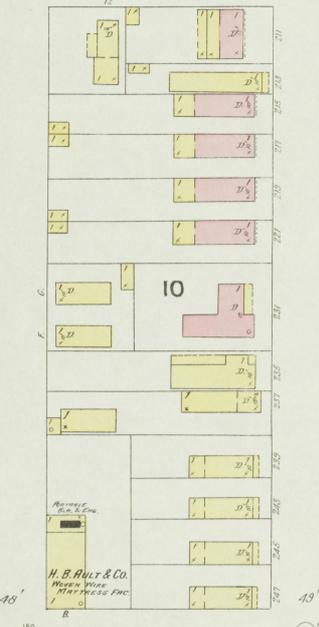
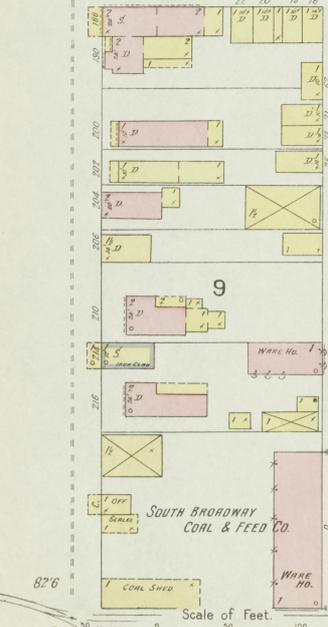
LAWRENCE

S. UPPER

20

W. CEDAR

E. CEDAR



WINSLOW

W. BOLIVAR

22 E.

BOLIVAR

SOUTH BROADWAY
COAL & FEED CO.
WARE HO.
COAL STAGE

H. B. AULT & CO.
WAGON WARE
WRECKING FAC.

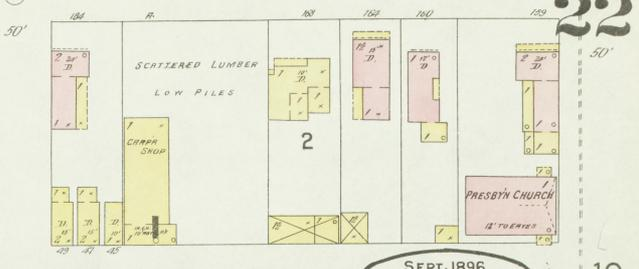
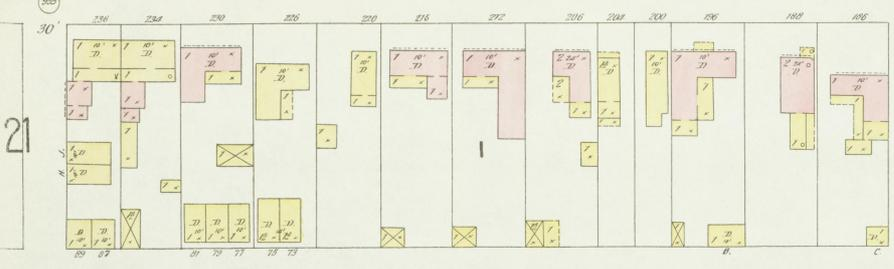
NOT OPENED



22

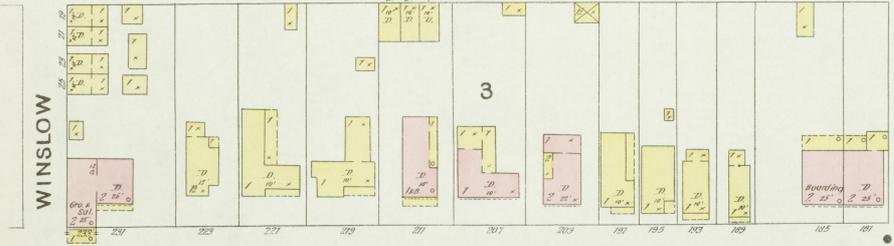
S. UPPER 21

22



VERTNER

SEPT-1896
LEXINGTON
KY


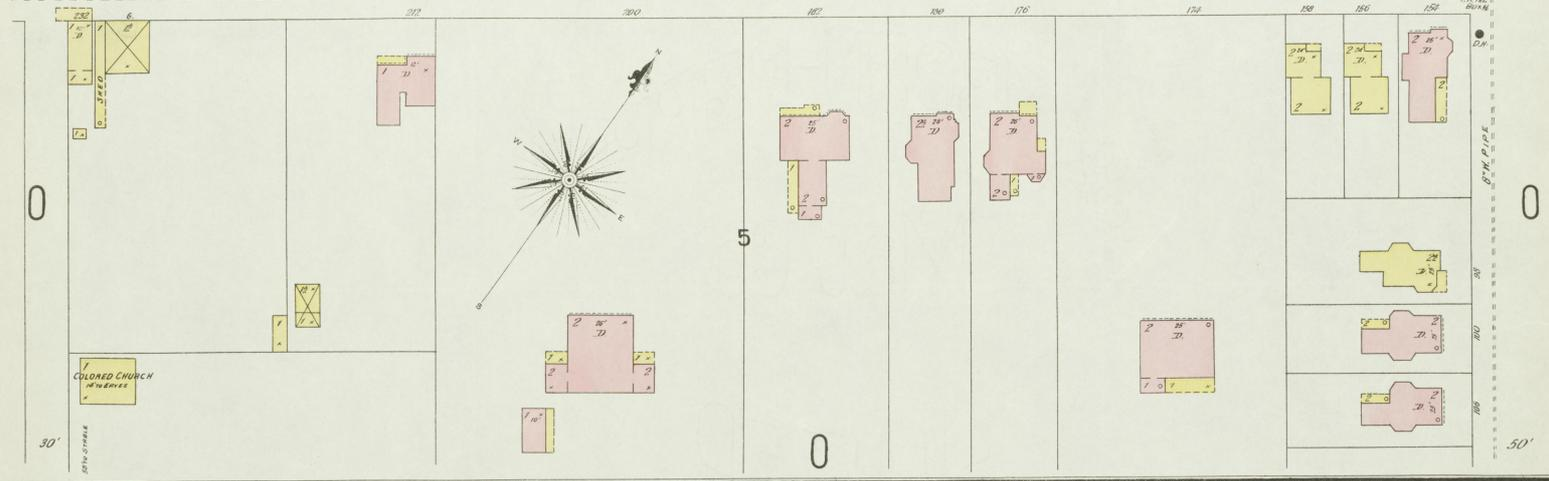


WINSLOW

E. PINE

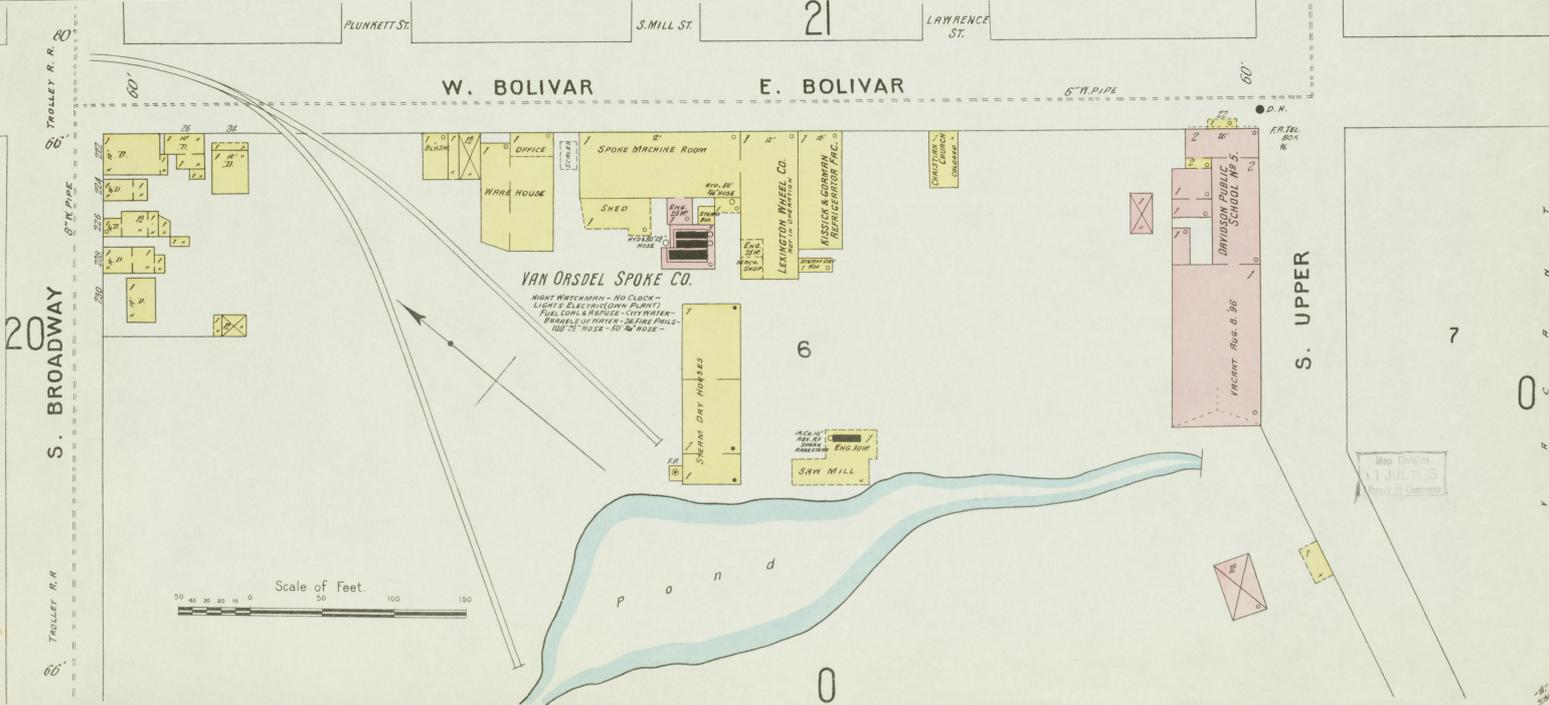
18
E. MAXWELL

S. LIMESTONE



W. BOLIVAR

E. BOLIVAR



VAN ORSOEL SPOKE CO.

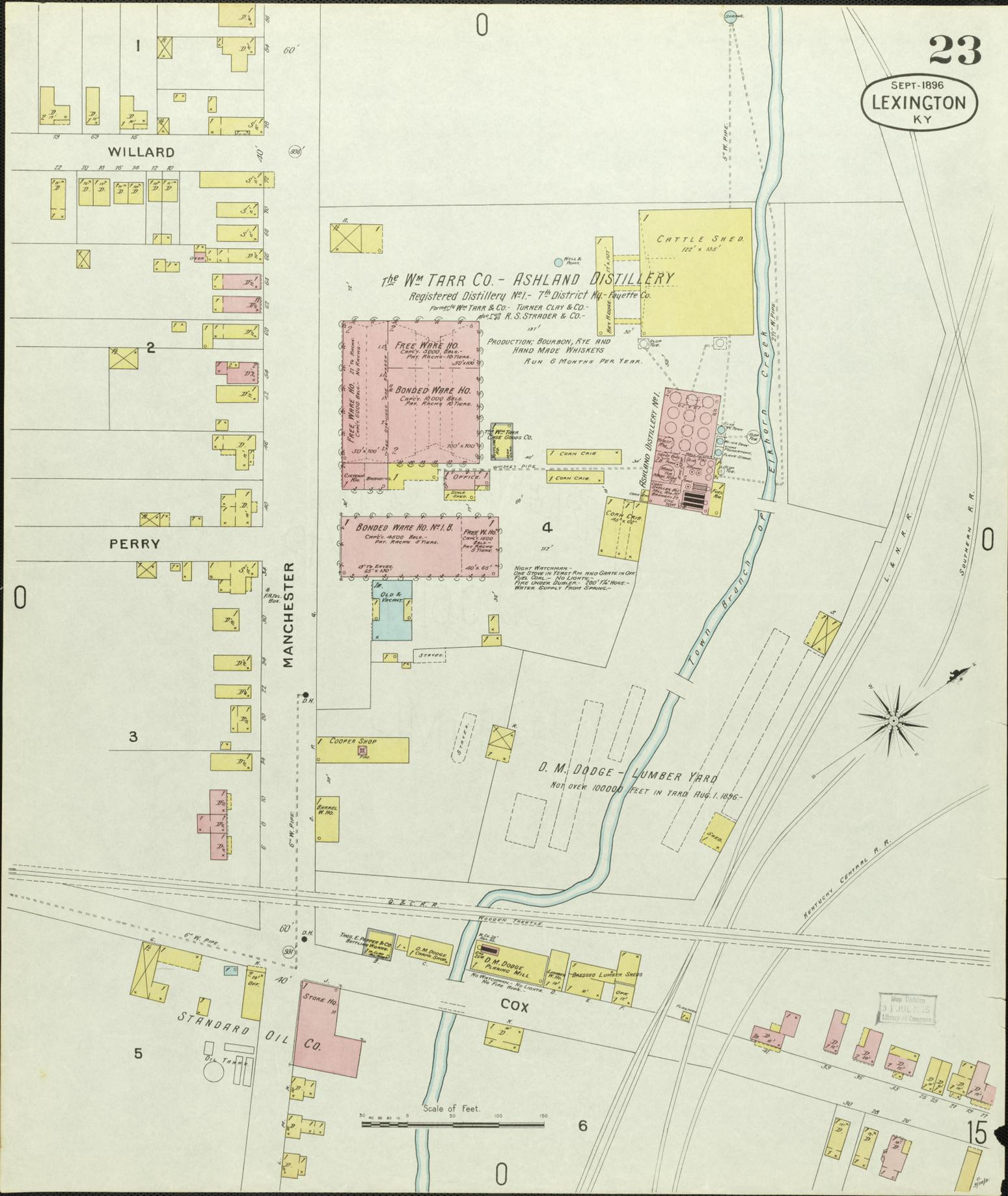
LEXINGTON WHEEL CO.

DAVIDSON CHURCH SCHOOL No. 5.

Scale of Feet.

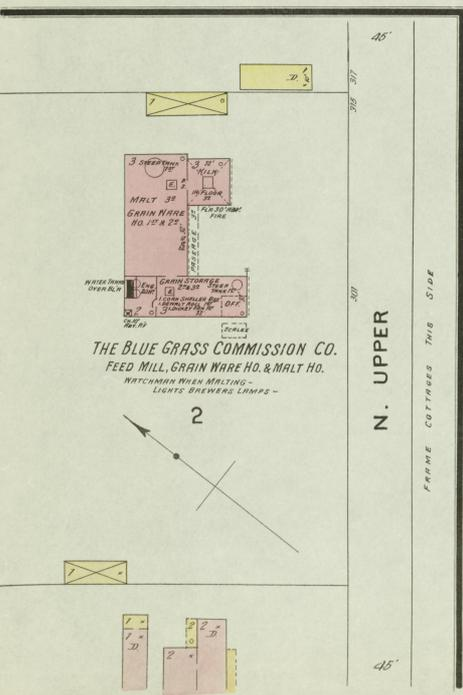
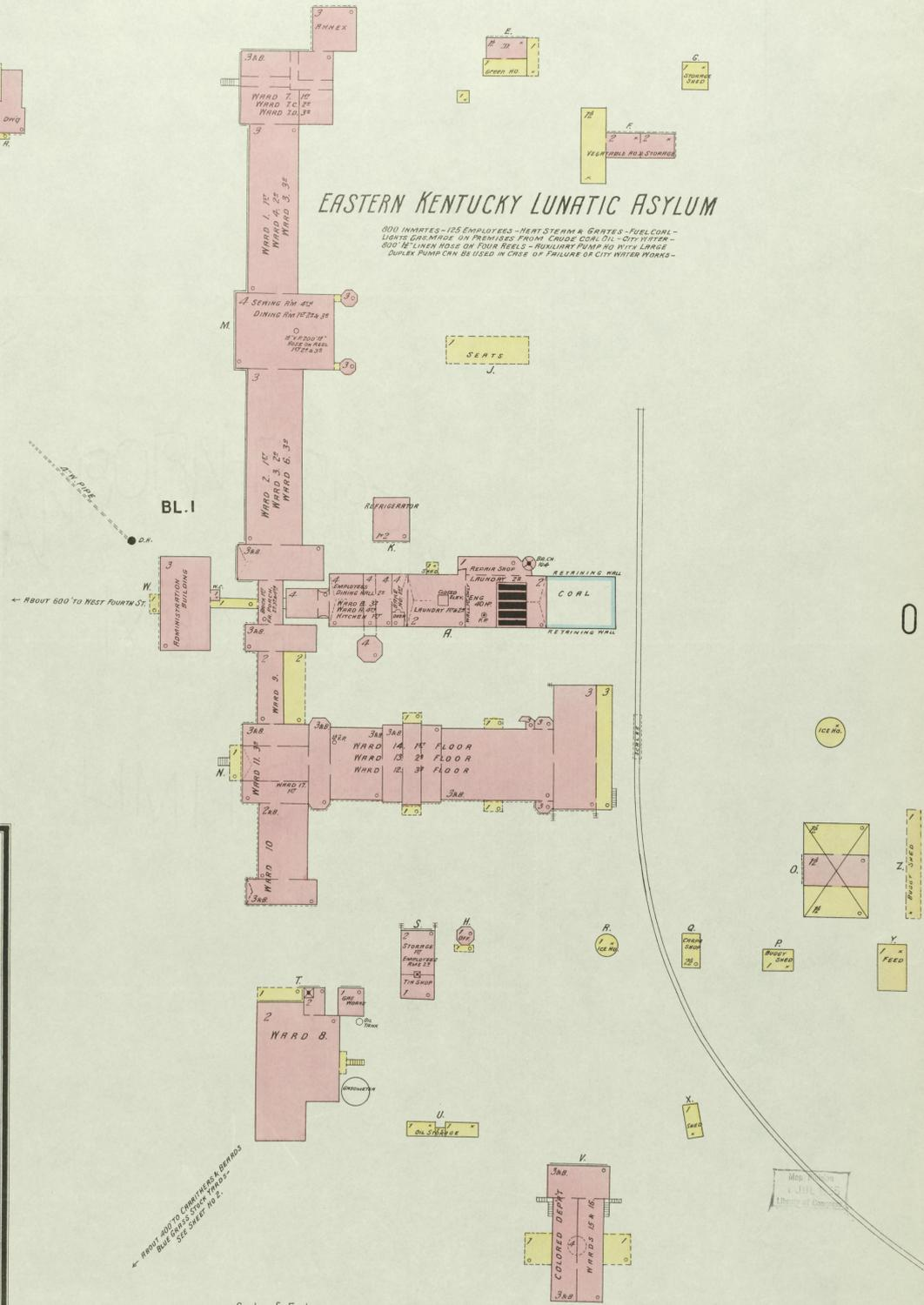
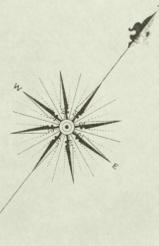


Map Printed
11 JULY 25
Henry H. Chapman



EASTERN KENTUCKY LUNATIC ASYLUM

800 INMATES - 125 EMPLOYEES - HEAT STEAM & GRATES - FUEL COAL - LIGHTS GAS MADE ON PREMISES FROM CRUDE COAL OIL - CITY WATER - 800 LB LIME ROSE ON FOUR REELS - AUXILIARY PUMP NO WITH LARGE DUMPER PUMP CAN BE USED IN CASE OF FAILURE OF CITY WATER WORKS -



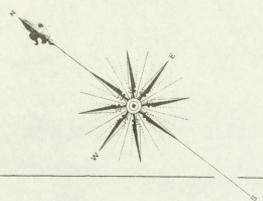
Scale of Feet.
0 20 40 60 80 100 120 140 160

N. UPPER
FRAME COTTAGES THIS SIDE

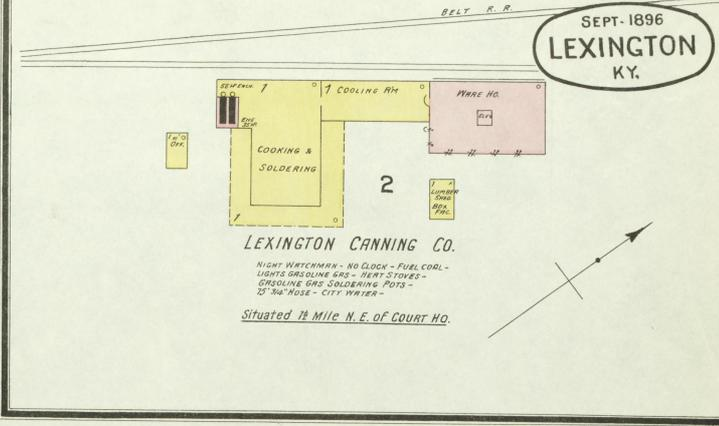
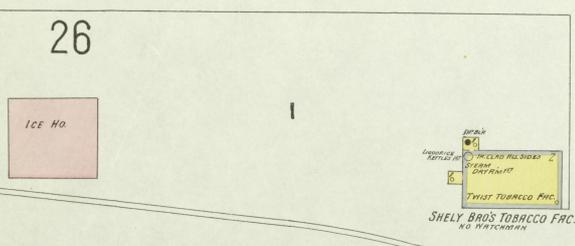
← FROM 200 TO CORNER OF BRASS
BLK. 522 STREET NO. 2.

Miss. J. H. ...
Library of Congress

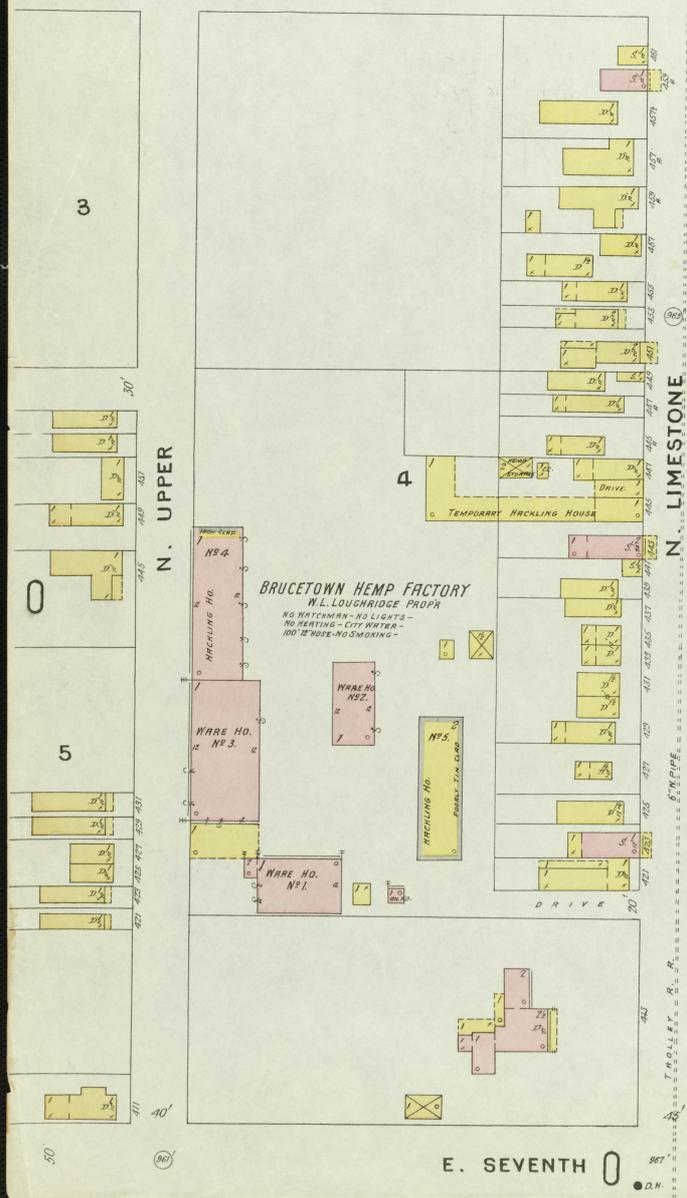
SEPT. 1896
LEXINGTON
KY.



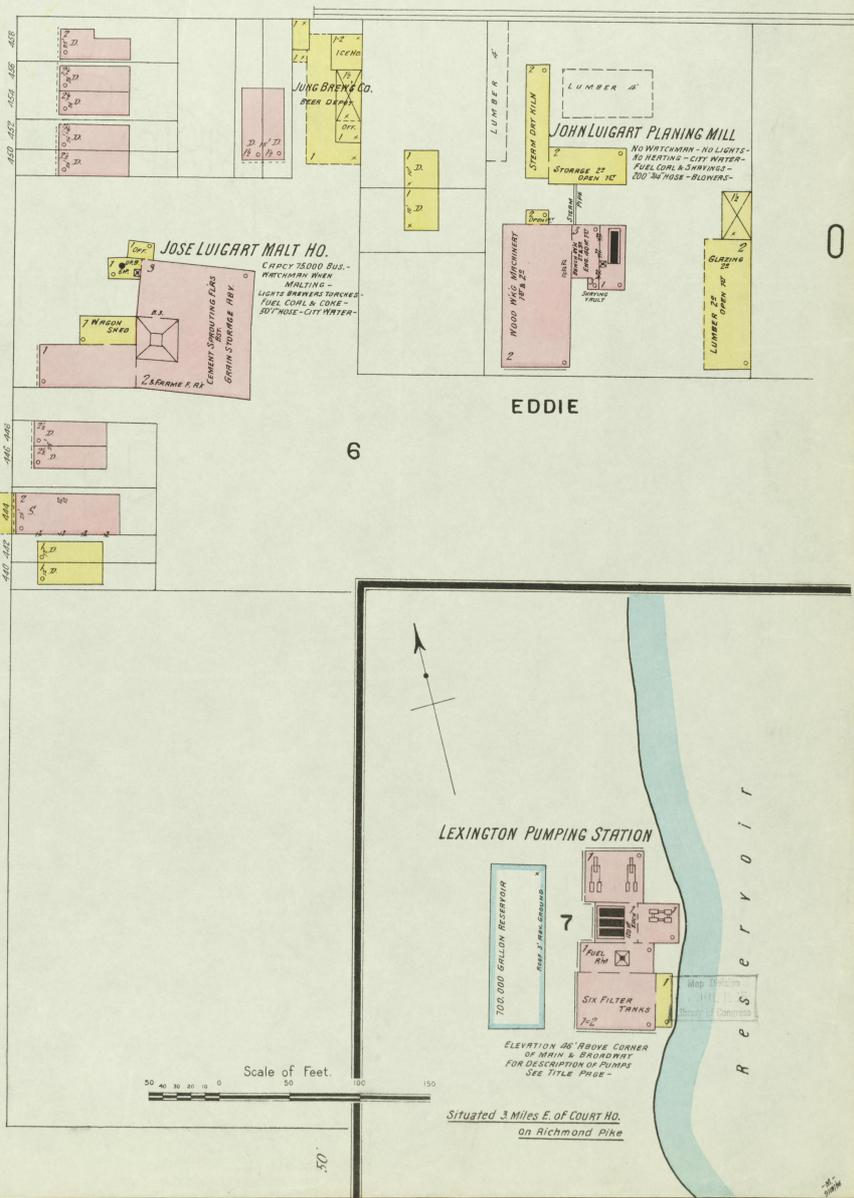
TROLLEY R. R. LOUDDN AV. 6" W. PIPE 6" W. PIPE



LEXINGTON CANNING CO.
NO HOT WATCHMAN - NO CLOCK - FUEL COAL -
LIGHTS GASOLINE ETC. - HEAT STOVES -
GASOLINE GAS SOLDERING POTS -
22 3/4" HOSE - CITY WATER -
SITUATED 1/2 MILE N. E. OF COURT HO.

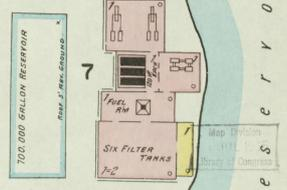


BRUCETOWN HEMP FACTORY
W. L. LOUGHBRIDGE PROP.
NO WATCHMAN - NO LIGHTS -
NO HEATING - CITY WATER -
NO ISLE - NO SMOKING -




JOHN LUGART PLANING MILL
NO WATCHMAN - NO LIGHTS -
NO HEATING - CITY WATER -
FUEL COAL & CHARCOAL -
200 3/4" HOSE - BLOWERS -

LEXINGTON PUMPING STATION



ELEVATION AS ABOVE CORNER
OF MAIN & BROADWAY
FOR DESCRIPTION OF PUMPS
SEE TITLE PAGE -

SITUATED 3 MILES E. OF COURT HO.
ON RICHMOND PIKE



SEPT. 1896
LEXINGTON
KY

Situated at SANDERSVILLE
3 Miles N.W. of P.O.

the COMMONWEALTH DISTILLERY CO. - STOLL, VANNATTA & CO.
Formerly STOLL, HAMILTON & CO - STOLL, CLAY & CO.
Registered Distillery No. 12 - 7th District - Fayette Co. Ky.

PRODUCTION BOURBON AND SOUR MASH WHISKEYS.
MASH 400 BUSHELS PER DAY - RUN 6 MONTHS PER YEAR.
NIGHT WATCHMAN AND CLOCK 3 STATIONS. NO HEATING - FIRE UNDER DOUBLER -
OPEN GRATE IN OFFICE - 100' CYL. - TWO FORCE PUMPS WITH 4" SHOWN -
SIX SMALL CHEMICAL FIRE EXTINGUISHERS - 200' of 1 1/2" HOSE -
WATER OBTAINED FROM SPRING.

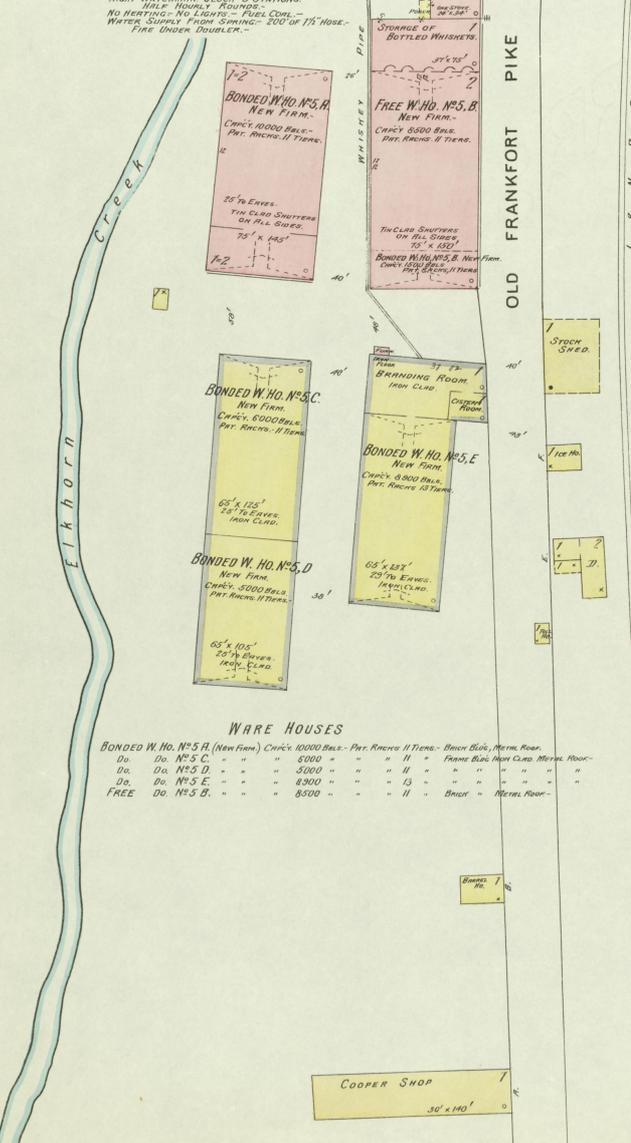
Also run as -
CREAM OF ANDERSON DISTILLERY
DUNHAM DISTILLERY
EDGECLIFF DISTILLERY
EDGEWOOD DISTILLERY
LYNWOOD DISTILLERY
OWL CREEK DISTILLERY
ROCKY FORK DISTILLERY
FOREST MILLS DISTILLERY
OLD BUCHHORN DISTILLERY
EVANS, GALLIGHAN & CO.

Situated 1 1/2 Miles W. of P.O.

JAS. E. PEPPER & CO. - PEPPER DISTILLERY
JAS. E. PEPPER, SOLE OWNER - FORMERLY HENRY CLAY DISTILLERY.
Registered Distillery No. 5 - 7th District - Fayette Co. Ky.

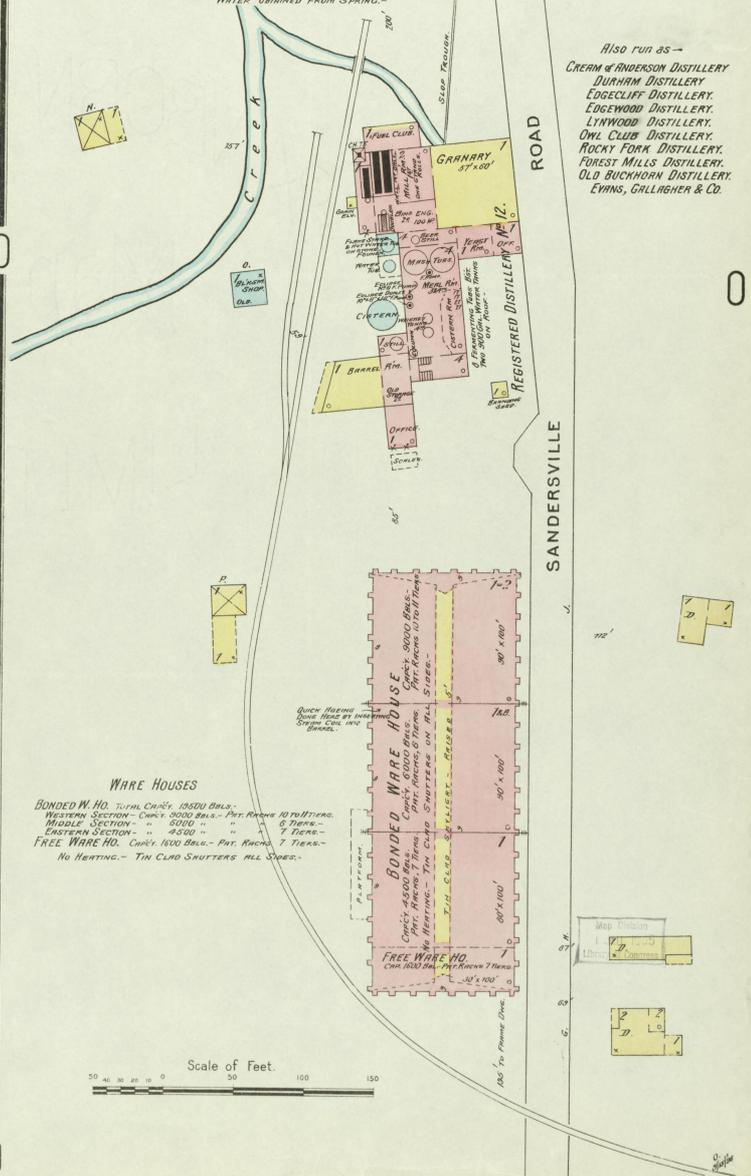
PRODUCTION BOURBON, RYE AND HAND MADE SOUR MASH WHISKEYS
CAPACITY 510 BUSHELS PER DAY - RUN 6 MONTHS OF YEAR.

NIGHT WATCHMAN, CLOCK, 3 STATIONS.
100' HOSE - FULLY ROUNDED.
NO HEATING - NO LIGHTS - FUEL COIL -
WATER SUPPLY FROM SPRING - 200' of 1 1/2" HOSE -
FIRE UNDER DOUBLER.




WARE HOUSES

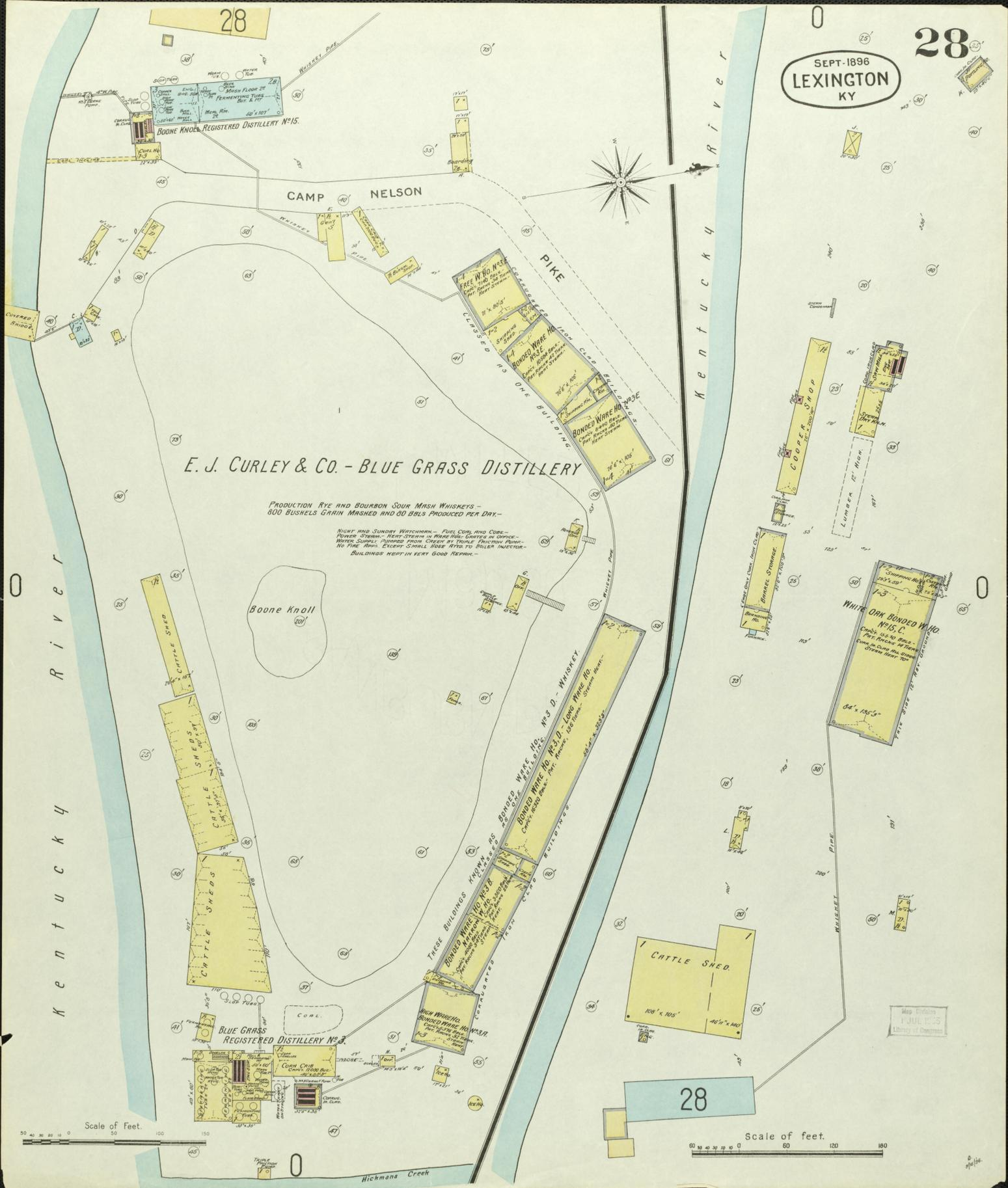
| | | | |
|-----------------------------------|----------------------|------------------------|-------------------------|
| BONDED W. HO. NO. 5, A (New Firm) | Capacity 10000 BALS. | Part. Ranges 11 TIERS. | Brown Blk., Metal Roof. |
| Do. No. 5, C. | 5000 | 11 | Frame Blk., Metal Roof. |
| Do. No. 5, D. | 5000 | 11 | " " " " |
| Do. No. 5, E. | 8000 | 13 | " " " " |
| FREE Do. No. 5, B. | 8000 | 11 | Brick - Metal Roof. |



WARE HOUSES

| | | | |
|------------------------------------|----------------------|------------------------|-------------------------|
| BONDED W. HO. NO. 12, A (New Firm) | Capacity 10000 BALS. | Part. Ranges 10 TIERS. | Brown Blk., Metal Roof. |
| Do. No. 12, B. | 5000 | 6 TIERS. | Frame Blk., Metal Roof. |
| Do. No. 12, C. | 4500 | 7 TIERS. | " " " " |
| FREE W. HO. NO. 12, B. | Capacity 1600 BALS. | Part. Ranges 7 TIERS. | Brick - Metal Roof. |





E. J. CURLEY & CO. - BLUE GRASS DISTILLERY

PRODUCTION RYE AND BOURBON SOUR MASH WHISKEYS -
800 BUSHELS GRAIN WASHED AND 60 BBL'S PRODUCED PER DAY.


NIGHT AND SUNDAY WATCHMAN - FUEL COAL AND COKE -
POWER STATION - KEYS STATION IN RIVER SIDE, COFFERS IN GORGE -
WATER SUPPLY PLUMBED FROM CHERRY BY TRIPLE FRICITION PUMP -
NO FIRE ALARMS EXCEPT SMALL HOSE PIPES TO BOILER INTERIOR -
BUILDINGS KEPT IN VERY GOOD REPAIR.

Boone Knoll


Kentucky River

Kentucky River

Scale of Feet.



Scale of feet.



Map drawn
JULY 1895
Library of Congress

SEPT. 1896
LEXINGTON
KY

KENTUCKY TROTTING HORSE BREEDERS ASSOCIATION GROUNDS

