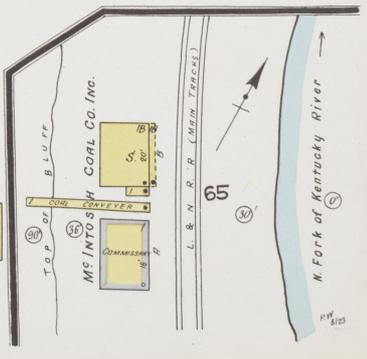


2
North Fork of Kentucky River

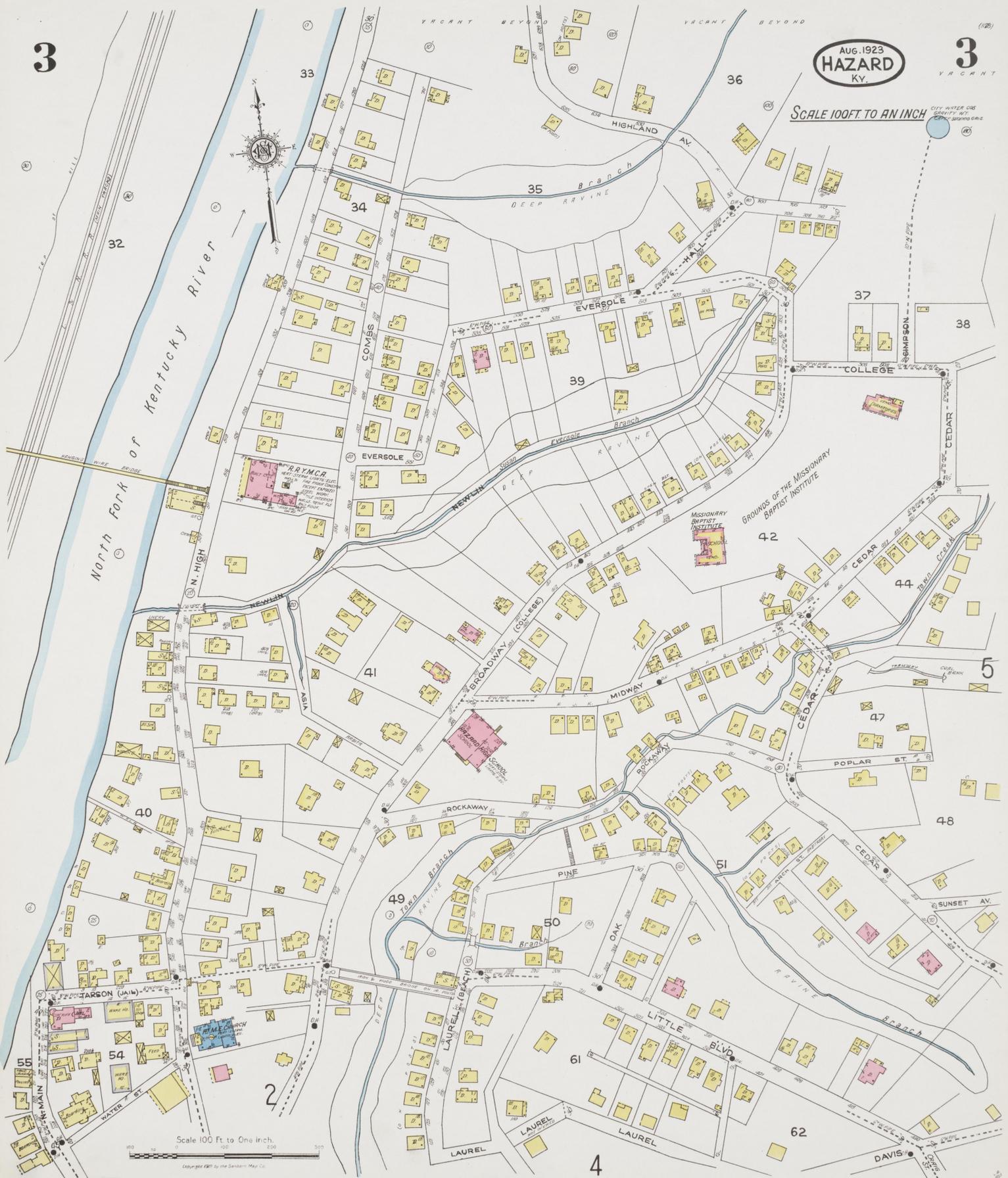


Scale of Feet.
0 50 100 150
Copyright 1923 by the Seaborn Map Co.



SCALE 100 FT. TO AN INCH

CITY WATER CO'S
SEWERAGE DIST.
GAS CO'S



Scale 100 Ft. to One Inch.

Copyright 1923 by the Sanborn Map Co.

4

3

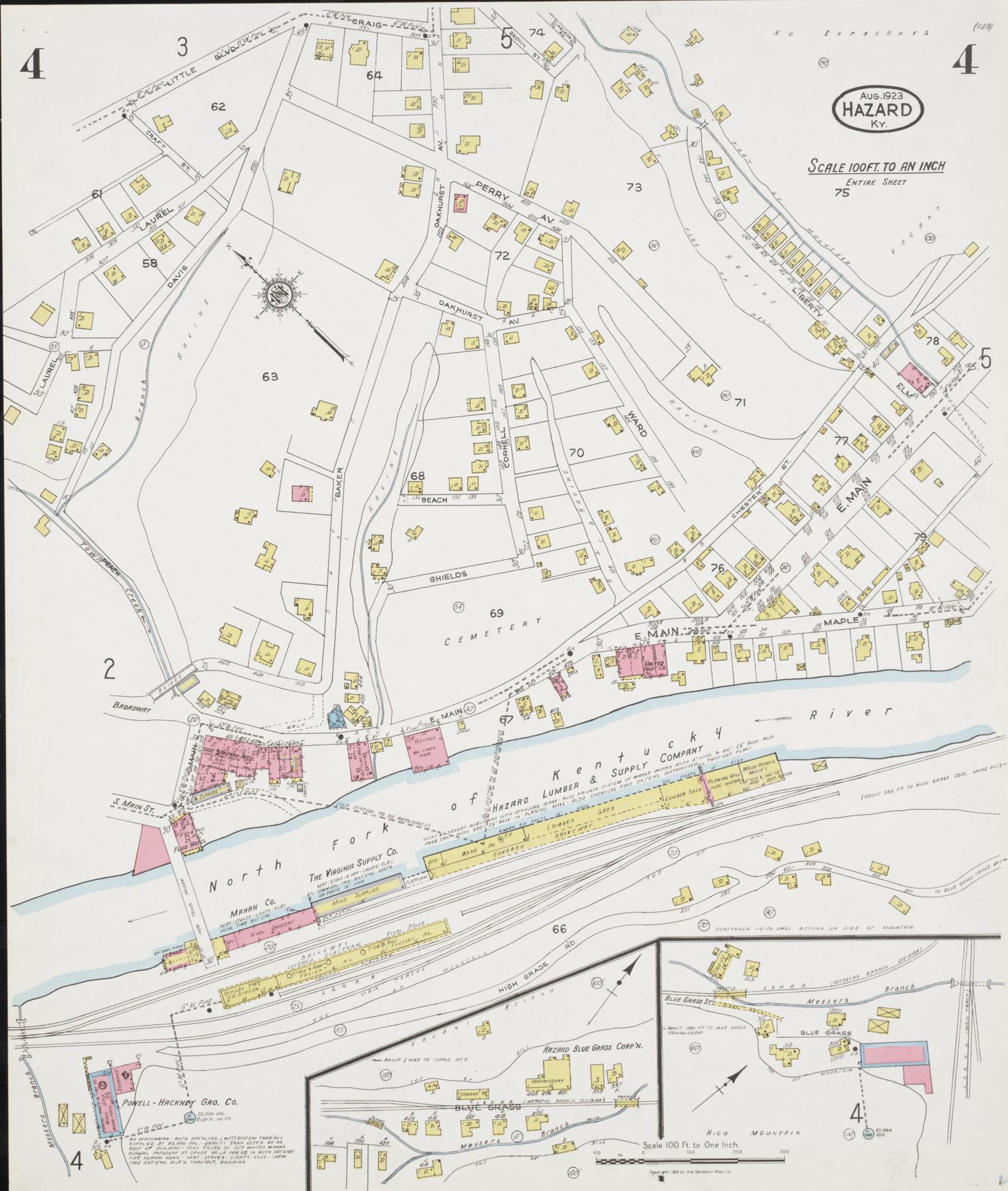
5

4

NO EXPOSURES (1128)

Aug. 1923
HAZARD
KY.

SCALE 100 FT. TO AN INCH
ENTIRE SHEET
75



2

5

69
CEMETERY

of HAZARD Kentucky
LUMBER & SUPPLY COMPANY

North Fork

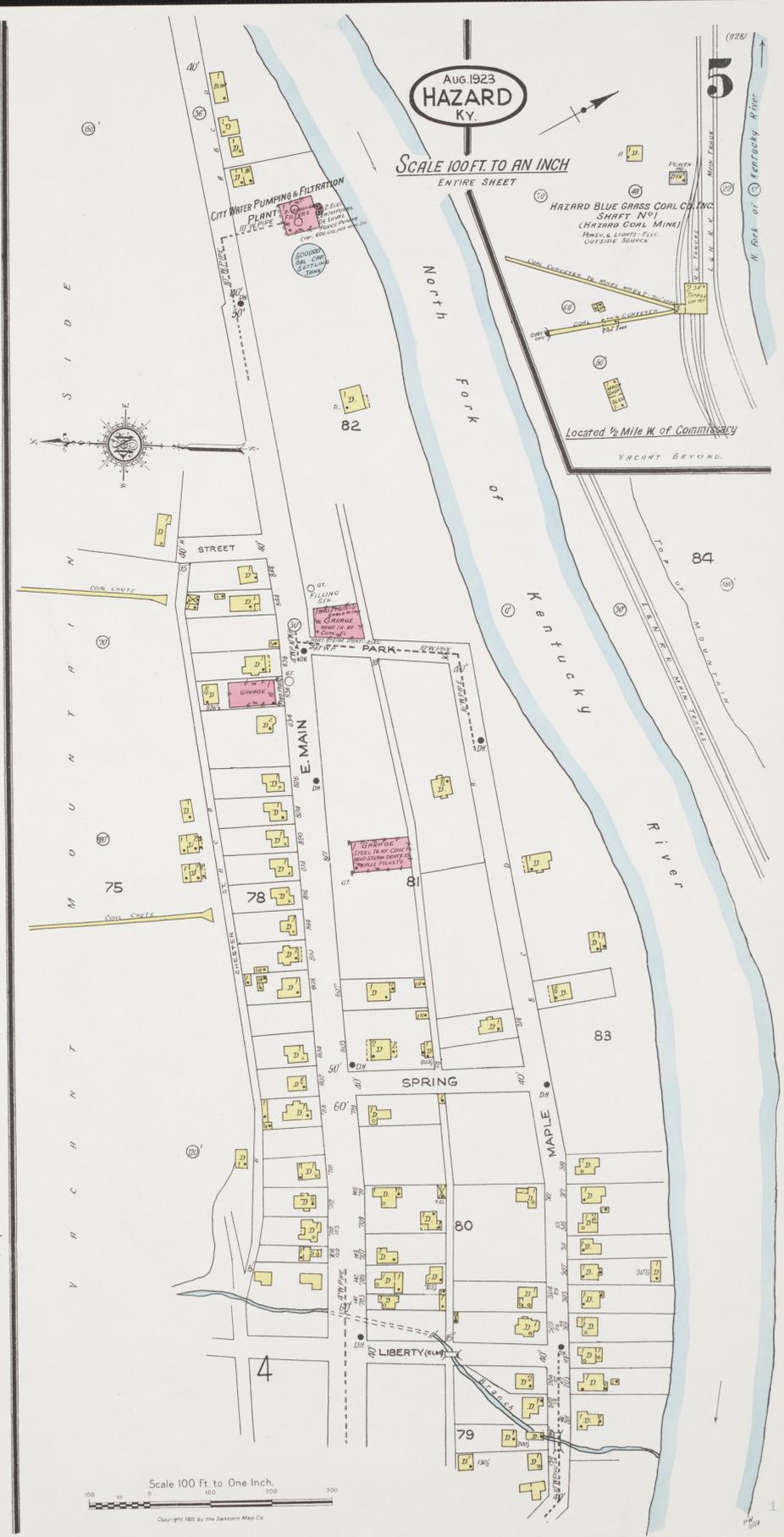
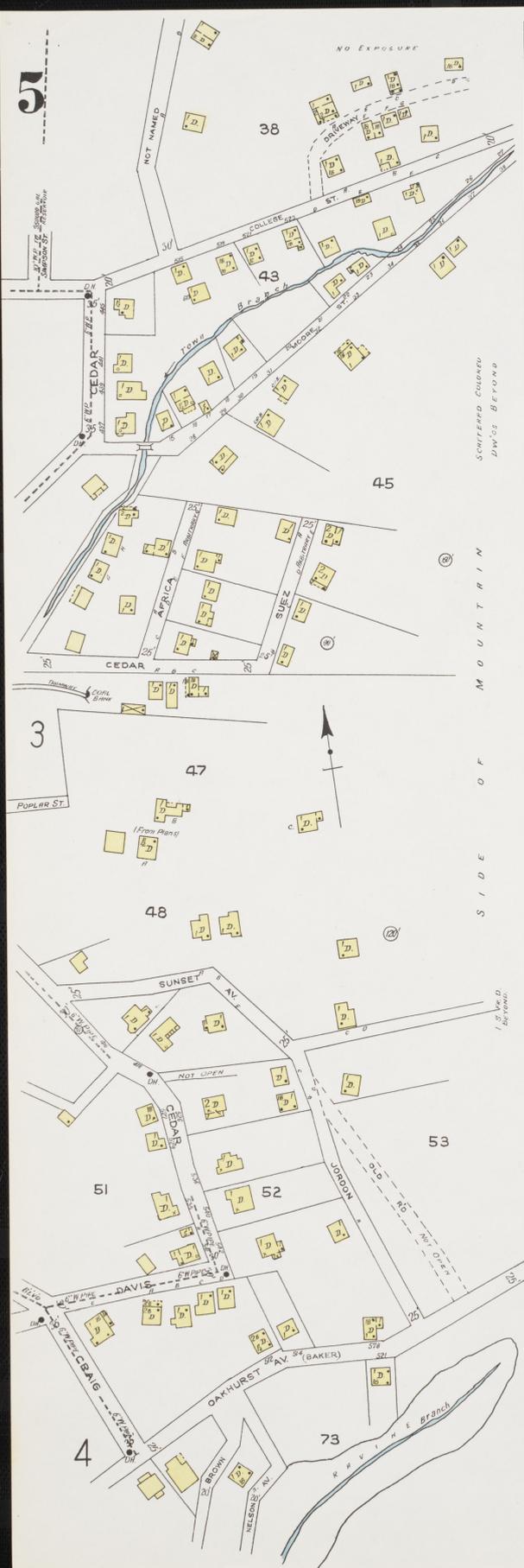
THE VIRGINIA SUPPLY CO.

HAZARD BLUE GRASS CORP.

POWELL-HACKNEY GRO. CO.

Scale 100 Ft. to One Inch.

Copyright 1923 by the Sanborn Map Co.



5

5

AUG. 1923
HAZARD
KY.

SCALE 100 FT. TO AN INCH
ENTIRE SHEET



S I D E
M O U N T A I N
V A R C H A N T



Copyright 1923 by the Sanborn Map Co.

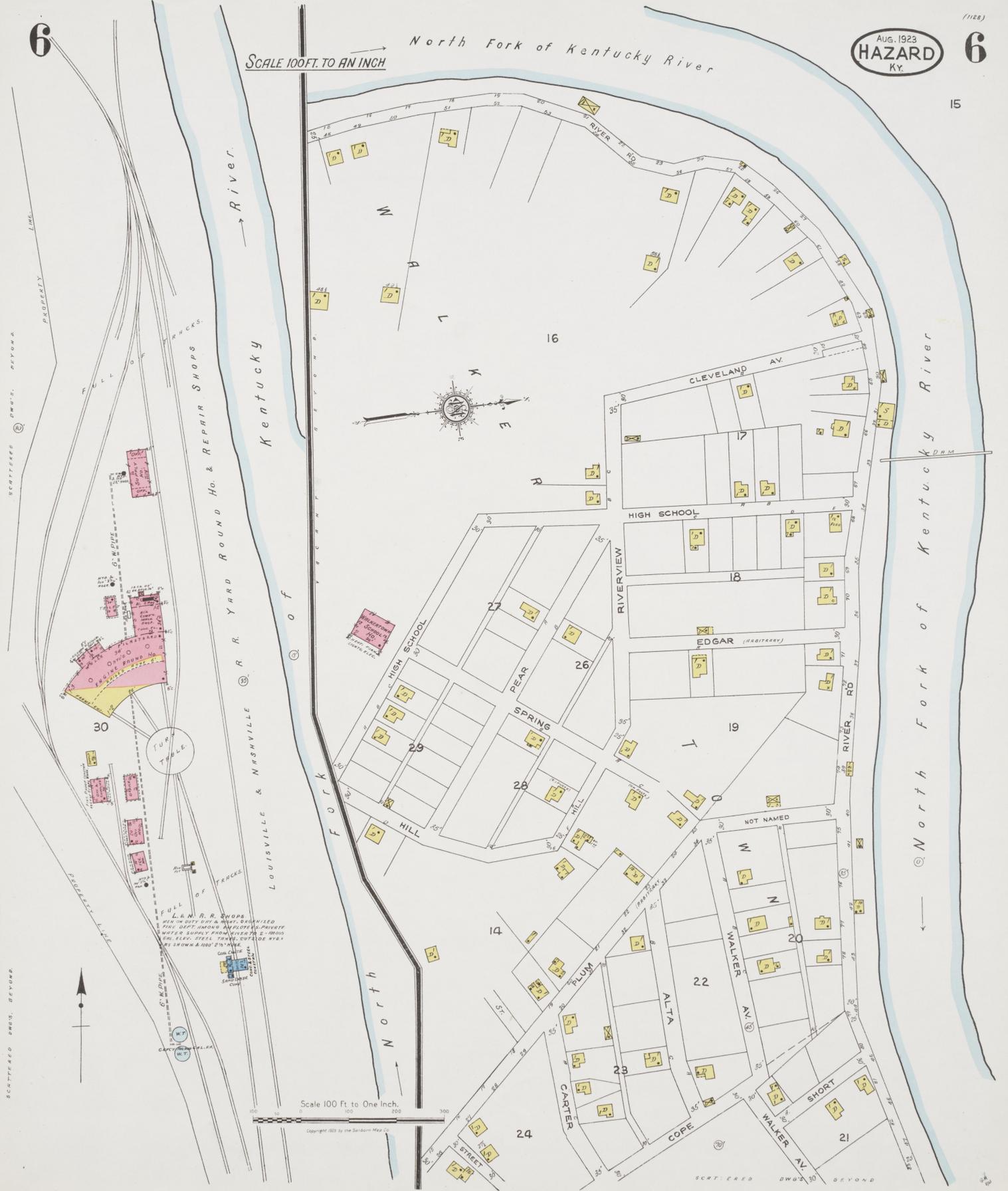
HAZARD BLUE GRASS COAL CO. INC.
(HAZARD COAL MINE)
PANEL & SHOTS TAKEN
OUTSIDE SOURCE
Located 1/2 Mile W. of Commissary
VACANT BEYOND.

Kentucky
River

(1923)

1

SCALE 100 FT. TO AN INCH



SCOTTED DWG'S. BEYOND
PROPERTY L.M.L.

SCOTTED DWG'S. BEYOND

© North Fork of Kentucky River

SCOTTED DWG'S. BEYOND

Scale 100 Ft. to One Inch.

Copyright 1923 by the Sanborn Map Co.

Aug. 1923
HAZARD
KY.

